

Connecticut Department of Energy & Environmental Protection Bureau of Materials Management & Compliance Assurance Water Permitting & Enforcement Division

MS4 Annual Report

Transmittal Form

For the General Permit to Discharge Stormwater from Small Municipal Separate Storm Sewer Systems (MS4)

Print or type unless otherwise noted. Please submit this completed transmittal form, fee, and the MS4 Annual Report as indicated at the end of this form.

Арр #:	
Doc #:	
Check #:	
Program	Stormwater Permits

CPPU USE ONLY

Part I: Annual Report General Information

1. 2.	Reporting Period (Calendar Year): <u>January 1, 2022-December 31, 2022</u> Provide the registration number for the existing general permit registration: <u>GSM000091</u>							
3.	Registrant Type (check one):	Fees						
	state institution/agency	\$375.00 [713]						
	federal institution/agency	\$375.00 [713]						
	🛛 municipality	\$187.50 [713]						
4.	4. Municipality name or Municipality name where institution is located: <u>Town of Canton</u>							
	The annual report will not be processed without the fee. The fee shall be non-refundable and shall be paid by							

check or money order to the Department of Energy and Environmental Protection (DEEP) or by such other method as the commissioner may allow.

Part II: Registrant Information

1.	Registrant (Name of Municipality or State or Federal Institut	ion/Agency): Town of Canton
	Mailing Address: 50 River Road	
	City/Town: Collinsville	State: CT Zip Code: 06022
	Business Phone: 860-658-3200	ext.:
	Contact Person: Robert Martin	Phone: 860-693-7863 ext.
	*E-mail: rmartin@TownofCantonCT.org	
	*By providing this e-mail address you are agreeing to receive offic address, concerning the subject registration. Please remember to receive e-mails from "ct.gov" addresses. Also, please notify DEEF	check your security settings to be sure you can

Part II: Registrant Information (continued)

2.	Billing contact, if different than the registrant.			
	Name: Atlas Technical Consultants, LLC			
	Mailing Address: 290 Roberts Street			
	City/Town: East Hartford	State: CT	Zip Code:	06108
	Business Phone: 860-282-9924	ext.:		
	Contact Person: Kay Lehoux	Phone: 860-93	33-9657	ext.
	E-mail: kay.lehous@oneatlas.com			
3.	Primary contact for departmental correspondence and in	nquiries, if diffe	erent than t	he registrant.
	Name: Atlas Technical Consultants, LLC			
	Mailing Address: 290 Roberts Street			
	City/Town: East Hartford	State: CT	Zip Code:	06108
	Business Phone: 860-282-9924	ext.:		
	Contact Person: Kay Lehoux	Phone: 860-93	33-9657	ext.
	*E-mail: kay.lehoux@oneatlas.com			
	*By providing this e-mail address you are agreeing to receive offici address, concerning the subject registration. Please remember to receive e-mails from "ct.gov" addresses. Also, please notify DEEP	check your securi	ty settings to	be sure you can
4.	Engineer(s) or other consultant(s) employed or retained	to assist in pre	paring the	annual report.
	Check here if additional sheets are necessary, and labe	and attach the	m to this sh	leet.
	Name: Atlas Technical Consultants, LLC			
	Mailing Address: 290 Roberts Street			
	City/Town: East Hartford	State: CT	Zip Code:	06108
	Business Phone: 860-282-9924	ext.:		
	Contact Person: Kay Lehoux	Phone: 860-93	33-9657	ext.
	E-mail: kay.lehoux@oneatlas.com			
	Service Provided: Annual Report Preparation			
5.	Check here if there are adjacent towns or other entities Management Plan is coordinated for a portion of the sub towns or entities:	ject MS4. If so,		

Part III: Registrant Certification

The registrant *and* the individual(s) responsible for actually preparing the annual report must sign this part. [If the registrant is the preparer, please mark N/A in the spaces provided for the preparer.]

"I have personally examined and am familiar with the information submitted in this document and all attachments thereto, and I certify that based on reasonable investigation, including my inquiry of the individuals responsible for obtaining the information, the submitted information is true, accurate and complete to the best of my knowledge and belief.								
I certify that this annual report transmittal is on complete and accurate forms as prescribed by the commissioner without alteration of the text.								
I certify that the following public notice requirements have been met.								
Annual Report Availability: At least forty-five (45) days prior to submission of each Annual Report to DEEP, pursuant to Section 4(d)(3) of the MS4 General Permit, each permittee shall make available for public review and comment a draft copy of the complete Annual Report. Comments on the Annual Report may be made to the permittee and are <i>not</i> submitted to DEEP. Reasonable efforts to inform the public of this document shall be undertaken by the permittee. Such draft copies shall be made available electronically on the permittee's website for public inspection and copying, consistent with the federal and state Freedom of Information Acts, and shall be made available, at a minimum, at one of the following locations: the permittee's main office or other designated municipal or institution office, a local library or other central publicly available location. Following submission of the Annual Report to DEEP, a copy of the final report shall be made available for public inspection during regular business hours.								
I understand that a false statement in the submitted information may accordance with section 22a-6 of the General Statutes, pursuant to s and in accordance with any other applicable statute.								
I also certify that the signature of the registrant, or a duly authorized r complies with section 22a-430-3(b)(2)(B) of the Regulations of Conn								
Sul	4/4/2023							
Signature of Chief Elected official or Principal Executive Officer	Date							
Robert Bessel	FIRST SELECTMAN							
Printed Name of Chief Elected official or Principal Executive Officer	Title (if applicable)							
havenous	4/3/2023							
Signature of Preparer (if different than above)	Date							
Kay Lehoux	Environmental Compliance Manager-Atlas							
Printed Name of Preparer	Title (if applicable)							
Note: Please submit 1) this completed Transmittal Form and the Fee	to:							
CENTRAL PERMIT PROCESSING UNIT DEPARTMENT OF ENERGY AND ENVIRONMENTAL PROTECTION 79 ELM STREET HARTFORD, CT 06106-5127								

2) a copy of this completed Transmittal Form and the Annual Report electronically to the following email address: <u>DEEP.StormwaterStaff@ct.gov</u>.

Refer to www.ct.gov/deep/municipalstormwater for information on Annual Report Templates or other additional information concerning the MS4 General Permit.

In the event that electronic submission is not available or possible, please contact the Stormwater Section at 860-424-3025.



2022 MS4 ANNUAL REPORT

Town of Canton, Connecticut

MS4 General Permit Town of Canton 2022 Annual Report Permit Number GSM 000091 January 1, 2022 – December 31, 2022 Primary MS4 Contact: Robert J. Martin, Director of Public Works 860-693-7863, <u>rmartin@townofcantonct.org</u>

This report documents Canton's efforts to comply with the conditions of the MS4 General Permit to the maximum extent practicable (MEP) from January 1, 2022 to December 31, 2022.

Part I: Summary of Minimum Control Measure Activities

1. Public Education and Outreach (Section 6 (a) (1) / page 19)

1.1 BMP Summary

ВМР	Activities in current reporting period	Sources Used (if applicable)	Method of Distribution	Audience (and number of people reached)	Measurable Goal	Department / Person Responsible	Additional details
1-1 Implement public education and outreach	1.Virtual Film Festival 2.RBV Training 3.5 th Annual WSFF	1.Online 2.84 Cherry Brook Road 3. Collinsville Town Auditorium	Farmington River Watershed Association (FRWA)	~500	Provide access to stormwater literature.	FRWA	
1-2 Address education/ outreach for pollutants of concern	 The impact of impervious cover, septic systems, and fertilizer use was discussed in a brochure and distributed at the Canton Town Hall. Earth Day Celebration 	1.Distribution of hardcopies 2.Not Applicable	1.Brochures 2. Planting of elm tree.	1.~25 1.10	Educate and provide pet waste and other waste management to the public.	Director of Public Works, Land Use, Farmington River Watershed Association	Refer to Attachment IV for a summary provided by the Farmington River Watershed Association of public education and

							outreach conducted in the Town.
Additional BMP: 1-3 Hazardous Waste Collection	In partnership with Farmington, Granby, and Simsbury. Collection days are provided per year.	Multiple websites. See "Additional Details".	Announcements through CTDEEP, Facebook, and Town website.	≥500	Educate and provide hazardous waste collections	Director of Public Works.	

1.2 Describe any Public Education and Outreach activities planned for the next year, if applicable.

1. Continue with Hazardous Waste collection days with the neighboring towns.

2. All of the above-mentioned activities (1-1, 1-2) are planned for 2023, with specific dates to be determined.

2. Public Involvement/Participation (Section 6(a) (2) / page 21)

2.1 BMP Summary

ВМР	Status (Complete, Ongoing, In Progress, or Not started)	Activities in current reporting period	Measurable Goal	Department / Person Responsible	Date completed or projected completion date (include the start date for anything that is 'in progress')	Location Posted	Additional details
2-1 Final Stormwater Management Plan publicly available	Completed	Not Applicable.	Provide public notice and access to the Town's Stormwater Management Plan.	Town Engineer/Town Planner	April 1, 2017	<u>Stormwater</u> <u>Management</u> <u>Plant</u>	
2-2 Comply with public notice requirements for Annual Reports (annually by 2/15)	Completed Annually	Public notice posted on Town Website.	Provide public notice and access to the MS4 Annual Report.	Town Engineer	Feb. 15, 2023	Annual Reports	Previous Annual Reports were submitted by February 15 th .
Additional BMP: 2-3 Hazardous Waste Collection	Ongoing	In partnership with Farmington, Granby, and Simsbury. Collection days are provided per year.	Educate and provide hazardous waste collections	Department of Public Works.	Annually	<u>Press Release</u> <u>DEEP</u>	
Additional BMP: 2-4 Establish Stormwater Committee.	Ongoing throughout permit lifetime.	This committee meets frequently with Atlas (consultant) over stormwater management techniques, implementation, and BMPs.	Coordinate and implement the Stormwater Management Plan across departments and commissions.	Department of Public Works/Land Use Departments	Established June 2017-Ongoing.	Not Applicable	
Additional BMP: 2-5 General Public Involvement	Ongoing throughout permit lifetime.	River Cleanup	Clean-up Connecticut Rivers	FRWA	2022	Multiple locations	

2.2 Describe any Public Involvement/Participation activities planned for the next year, if applicable.

- 1. Annual Spring Clean-up Event
- 2. Earth Day Celebration
- 3. Brochures to be distributed on the Stormwater Retrofit Program.

3. Illicit Discharge Detection and Elimination (Section 6(*a*) (3) and Appendix B / page 22)

3.1 BMP Summary

ВМР	Status (Complete, Ongoing, In Progress, or Not started)	Activities in current reporting period	Measurable Goal	Department / Person Responsible	Date completed or projected completion date (include the start date for anything that is 'in progress')	Additional details
3-1 Develop written IDDE program (Due 7/1/19)	Complete	Not Applicable	Develop written plan of IDDE program	Chief Administrative Officer/Town Engineer/ Town Planner	October 24 th , 2018	The Town completed a written IDDE Program, which can be located through the Town's website.
3-2 Develop list and maps of all MS4 stormwater outfalls in priority areas (Due 7/1/20)	Complete	Atlas has completed mapping of all outfalls and priority area mapping. The Town, with the assistance of Atlas, will continue QA/QC processes of reviewing GIS systems and editing as necessary.	All outfalls mapped.	Town Engineer/Atlas	Fall 2021	Mapping and data will be continually maintained as outfalls are tested, repaired, etc.
3-3 Implement citizen reporting program (Ongoing)	Complete	Citizen Reporting is maintained electronically by the Canton Town Planner.	Provide a reporting mechanism and log.	Chief Administrative Office, Town Engineer, Town Planner	Ongoing-started in Nov. 2018.	Citizens may report illicit discharges by contacting the Land Use Department or reporting dry weather discharges via the Q-Notify System.
3-4 Establish legal authority to prohibit illicit discharges (Due 7/1/19)	Complete	The Town has written and adopted a Stormwater Connection Ordinance.	Establish legal authority to prohibit illicit discharges.	Chief Administrative Officer, Town Engineer, Town Planner.	October 24 th , 2018	Stormwater Ordinance Connection
3-5 Develop record keeping system for IDDE tracking (Due 7/1/17)	Ongoing	The Town continues to maintain a list of reports that include the IDDE.	Maintain list.	Chief Administrative Officer, Town Engineer, Town Planner	October 24 th , 2018	Maintaining of records of reported IDDEs is maintained by the Town Department of Public Works.
3-6 Address IDDE in areas with pollutants of concern	Ongoing	Dry Weather screening was conducted at 98 outfalls throughout the Town of Canton.	Wet weather testing and additional investigation as necessary.	Town Engineer, Atlas	Ongoing- Started in 2021	Atlas assists the Town with impaired outfall sampling and inspections. All outfalls to impaired waterbodies have been inspected and sampled. Dry weather

						screenings are underway throughout the entirety of the Town. IDDEs area documented and investigated as needed, if observed during dry weather screenings.
Additional BMPs: 3-7 Consolidate IDDE Tracking Spreadsheets	Ongoing	Continuously working towards developing a master IDDE tracking spreadsheet.	Compile all IDDE tracking requirements into one spreadsheet.	Town Engineer, Town Planner	Ongoing- Started in 2021	Tracking of reported IDDEs is maintained by the Town Department of Public Works

3.2 Describe any IDDE activities planned for the next year, if applicable.

1. Continue wet weather testing at outfalls to impaired waters

2. Continue follow-up dry weather screening/testing

3. Respond to any illicit discharge complaints

4. Ensure all employees involved in IDDE Program understand the logging process.

3.3 Provide a record of all citizen reports of suspected illicit discharges and other illicit discharges occurring during the reporting period and SSOs occurring July 2021 through end of reporting period using the following table.

Illicit discharges are any unpermitted discharge to waters of the state that do not consist entirely of stormwater or uncontaminated groundwater except those discharges identified in Section 3(a)(2) of the MS4 general permit when such non-stormwater discharges are not significant contributors of pollution to a discharge from an identified MS4.

Location (Lat long/ street crossing /address and receiving water)	Date and duration of occurrence	Discharge to MS4 or surface water	Estimated volume discharged	Known or suspected cause / Responsible party	Corrective measures planned and completed (include dates)	Sampling data (if applicable)
OF-105	4/13/2021	Yes	Unknown	TBD	Pending SSOs investigation. Sampling data was indicative of elevated concentrations of bacteria; however, it is unclear whether the bacteria concentrations are indicative of a septic failure or natural background conditions.	Refer to Part II: Impaired Waters Investigation and Monitoring of this report.
OF-107	4/13/2021	Yes	Unknown	None	Based on analytical results, this discharge is groundwater influence.	Refer to Part II: Impaired Waters Investigation and Monitoring of this report.
50 Bristol Drive	7/22/2021	Unnamed Brook	Unknown	Breakout of septic system	Evaluation by FVHD showed a breakout of the septic system. A replacement 1,250 gallon septic tank and 538 sq.ft leach field was installed and approved by FVHD in October 2021.	None.

				2022		
35 Trailsend Drive	4/8/2022	Unnamed Brook	Unknown	The septic tank was reported in poor condition.	The septic system was evaluated by the FVHD, and a permit for tank replacement was granted. An engineering plan is shown for the installation of a new 1,000-gallon septic tank.	None.
9 Noja Trail	5/10/2022	Unnamed Brook	Unknown	Out-of-level and cracked at outlet side.	A 1,250-gallon septic tank was installed, and the existing tank was abandoned. Other corrective measures were listed as the installation of a 6-hole D-Box.	None.
21 Bristol Drive	5/8/2022	Unnamed Brook	Unknown	Not stated.	Installation of a new septic system, including sewer-piping, septic tank, and leaching area was completed for the real estate sale of the property. The original septic tank was reported as abandoned.	None.
24 Bristol Drive	6/10/2022	None.	Unknown	Not stated.	An application for a site evaluation of the septic system was requested in May 2022. The site was evaluated, and the evaluation found that the system could be repaired; however, system failures were not listed. Recommendations listed included the proper abandonment of the old septic tank and other hollow structures, installation of a new septic tank with an outlet baffle filter, and to provide a total of 495 square feet of leaching area.	None.
50 Bristol Drive	7/22/2022	None.	Unknown	Breakout	A site evaluation was completed due to septic breakout at this property (See 2021). Subsequently, a new septic tank was installed. The leaching system was found non-compliant relative to the MLSS requirements, however, an exception was granted, as it was unlikely to result in a health hazard.	None.

3.4 Provide a summary of actions taken to address septic failures using the table below.

Method used to track illicit discharge reports	Location and nature of structure with failing septic systems	Actions taken to respond to and address the failures	Impacted waterbody or watershed, if known	Dept. / Person responsible
		2021 Septic Failures		
Farmington Valley Health District (FVHD)	14 Sweetheart Mountain-Septic tank in poor condition	New tank installed	Unknown	FVHD
	52 Country Lane-no failure	New tank & fields installed	None.	FVHD
	12B Freedom-Truck damaged septic tank	New tank installed	Unknown	FVHD
	32 E Mountain-Unknown nature	Site evaluation, and new tank installed	Unknown	FVHD

13 Sweetheart Mountain-Pool installation	New tank installed	None.	FVHD
17 Pond RdReal Estate Inspection	New tank & fields installed	Unknown	FVHD
19 Deer Run-House sale	New tank and fields installed	Unknown	FVHD
57 Sterling-Addition	New building sewer line installed	Unknown	FVHD
17 Mohawk-Deteriorated septic tank	New tank and d-box installed	Unknown	FVHD
50 Bunker Hill-"old"	Site evaluation completed no repair work.	Unknown	FVHD
23 Pine Acres-"leach field is full"	New tank and fields installed	Unknown	FVHD
144 Indian Hill-fields failing	New tank and fields installed	Unknown	FVHD
620 Albany-"tank needs replacement"	New tank installed	Unknown	FVHD
6 Erickson-septic tank in poor condition	New tank installed	Unknown	FVHD
111 Wright-tank collapse	New tank installed	Unknown	FVHD
51 Breezy Hill-Addition request	No action	Unknown	FVHD
8 Silver Mine Acres-septic tank in poor condition	New tank installed	Unknown	FVHD
17 Woodland-tank in poor condition	New tank and d-box installed	Unknown	FVHD
50 Bristol-"breakout"	PE required to design repair	Unknown	FVHD
82 Washburn-new barn	Building sewer pipe installed	None.	FVHD
25 Old Canton-failure	New tank and fields installed	Unknown	FVHD
70 Trailsend-failure	New tank and fields installed	Unknown	FVHD
11 Country-cracked tank	New tank installed	Unknown	FVHD
50 Cherry Brook-tank in poor condition	New tank installed	Unknown	FVHD
5 Uplands-tank in poor condition	New tank and d-box installed	Unknown	FVHD
7 Woodridge Circle-failed inspection	New tank and fields installed	Unknown	FVHD
6 West View-aged	New tank and fields installed	Unknown	FVHD
21 Birch Knoll-addition	New building sewer line installed	Unknown	FVHD
81 Morgan-failure	New fields installed	Unknown	FVHD
139 Indian Hill-tank in poor condition	New tank and d-box installed	Unknown	FVHD
10 Shagbark-septic tank in poor condition	New tank and d-box installed	Unknown	FVHD
308 East Hill-leach fields wet	Site evaluation complete-no repair work	Unknown	FVHD

	30 Morgan-septic breakout	Effluent pipe and fields installed	Unknown	FVHD
	5 Shagbark-system saturated	New tank and fields installed	Unknown	FVHD
	9 Erickson-leaching fields not working	New fields installed	Unknown	FVHD
	4 Noja-septic tank in poor condition	New tank installed	Unknown	FVHD
	115 Indian Hill-clog in grey water	Pipe replaced	Unknown	FVHD
	121 Indian Hill-needs new leach field	No action yet	Unknown	FVHD
	50 Dry Bridge-old	Site evaluation completed-no repair work	Unknown	FVHD
	41 Country-unknown	New tank installed	Unknown	FVHD
	760 Cherry Brook-addition	New tank installed.	Unknown	FVHD
		2022 Septic Failures		1
Farmington Valley Health District (FVHD)	35 Trailsend Drive- The septic tank was reported in poor condition.	The septic system was evaluated by the FVHD, and a permit for tank replacement was granted. An engineering plan is shown for the installation of a new 1,000-gallon septic tank.	Unnamed brook and wetlands area nearby with potential for impact.	FVHD
Farmington Valley Health District (FVHD)	9 Noja Trail- Out-of-level and cracked at outlet side.	A 1,250-gallon septic tank was installed, and the existing tank was abandoned. Other corrective measures were listed as the installation of a 6-hole D-Box.	Unnamed brook and wetlands area susceptible to impact.	FVHD
Farmington Valley Health District (FVHD)	21 Bristol Drive- Not stated.	Installation of a new septic system, including sewer-piping, septic tank, and leaching area was completed for the real estate sale of the property. The original septic tank was reported as abandoned.	Potential impact to unnamed brook.	FVHD
Farmington Valley Health District (FVHD)	24 Bristol Drive-Not stated.	An application for a site evaluation of the septic system was requested in May 2022. The site was evaluated, and the evaluation found that the system could be repaired; however, system failures were not listed. Recommendations listed included the proper abandonment of the old septic tank and other hollow structures, installation of a new septic tank with an outlet baffle filter, and to provide a total of 495 square feet of leaching area.	None.	FVHD
Farmington Valley Health District (FVHD)	50 Bristol Drive-Breakout	A site evaluation was completed due to septic breakout at this property. Subsequently, a new septic tank was installed. The leaching system was found non-compliant relative to the MLSS requirements, however, an exception was granted, as it was unlikely to result in a health hazard.	None.	FVHD

3.5 Briefly describe the method and effectiveness of said method used to track illicit discharge reports.

Residents of the Town of Canton can report illicit discharges directly to the Land Use Department or through the Q-Notify System. Staff then perform investigations on the illicit discharges. Digital Records on the Town server are used for tracking illicit discharges. While illicit discharge reporting from the public has remained low, the current system in place is adequate to meet the requirements of the MS4 Permit. Illicit discharges relating to septic systems are reported/documented by the Farmington Valley Health District (FVHD).

3.6 IDDE reporting metrics

Metrics	
Estimated or actual number of MS4 outfalls	225 (est.)
Estimated or actual number of interconnections	11 (est.)
Outfall mapping complete	95% (ongoing)
Interconnection mapping complete	90%
System-wide mapping complete (detailed MS4 infrastructure)	60%
Outfall assessment and priority ranking	100%
Dry weather screening of all High and Low priority outfalls complete	80%
Catchment investigations complete	90%
Estimated percentage of MS4 catchment area investigated	62%

3.7 Briefly describe the IDDE training for employees involved in carrying out IDDE tasks including what type of training is provided and how often it is given (minimum once per year).

Best Management Practice is provided to all DPW staff for new procedures, as determined by the Stormwater Committee, utilizing the Stormwater Management Plan and information provided by NEMO to train Town employees. Town employees are also trained on an annual basis by Atlas Technical Consultants, reviewing the Stormwater Management Plan, illicit discharge identification, and other applicable information of the MS4 GP.

4. Construction Site Runoff Control (Section 6(a) (4) / page 25)

4.1 BMP Summary

ВМР	Status (Complete, Ongoing, In Progress, or Not started)	Activities in current reporting period	Measurable Goal	Department / Person Responsible	Date completed or projected completion date (include the start date for anything that is 'in progress')	Additional details
4-1 Implement, upgrade, and enforce land use regulations or other legal authority to meet requirements of MS4 general permit (Due 7/1/20)	Completed	In early January 2022, the Town and Atlas met to discuss aspects of the MS4 Permit. The Town is continuing to research tools and options to enforce land use regulations or other legal authority of privately owned properties to meet the requirements of the MS4 Permit. The ZEO maintains records of identifiable complaints, inspections, and notices of violations served, orders issued, or any other actions taken in relation to Section 7.13 of the Zoning Regulations.	Revise land- use regulations.	Town Planner, Zoning Enforcement Officer, Wetlands Agents	The updated Zoning Regulations were adopted on April 2nd, 2014. These regulations incorporated a detailedStormwater Management Plan Requirement, (Section 7.13 of the Town's Zoning Regulations), to address all new developments or other disturbances to an existing development that disturbs ten thousand square feet or more of an area exposed to rainfall.Enforcement under the Town's Zoning Regulation is as follows: "The ZEO is authorized to issue a stop work order, cease and desist order, cease and correct order, or any order to undertake specified actions if in his or her judgement the use of land, buildings and other structures, or the construction, reconstruction, enlargement, extension, moving or structural alteration of a building or other structure, are not being carried out in compliance with these regulations, or any permit or variance" (pp 230 of Canton Zoning Regulations, effective 2014, revised October 29, 2021) issued.	Zoning Regulations
4-2 Develop/Impleme nt plan for interdepartmental coordination in site plan review	Completed-Ongoing for permit lifetime.	A Stormwater Management Plan is to be included as part of site plans for all applicable developments. All site plans are submitted to a commission for review.	Develop/impl ement plan for interdepartm ental coordination in site plan	Town Engineer	Town municipal departments have coordinated since the beginning of the MS4 Permit in 2017. In 2019, the WPCF and DPW redeveloped their facilities in compliance with MS4 construction requirements, and retain stormwater drainage on-site.	Zoning Regulations: In 2019, the WPCF and DPW redeveloped their facilities in compliance with

and approval (Ongoing)		According to these regulations, "Other technical and minor modifications may be approved jointly by the Zoning Enforcement Officer, Building Official and Fire Marshal, or with the consultation of other relevant Town Staff when proposed changes are limited todrainage; grading; erosion and sedimentation controls"(Zoning Regulations, effective 2014, revised October 29, 2021).	review and approval.			MS4 construction requirements and retain stormwater
4-3 Review site plans for stormwater quality concerns (Ongoing)	Completed-Ongoing for permit lifetime.	The Town continues to utilize zoning regulations and processes as a way of reviewing site plans for stormwater quality concerns. This year, five (5) site plans were reviewed by the Town with applicable stormwater quality concerns.	Issue review comments, and review revised plans for compliance.	Zoning Enforcement Officer, Wetlands Agents, Town Engineer	Completed in June 2018. This process is continued to present.	
4-4 Conduct site inspections (Ongoing)	Ongoing throughout permit lifetime.	Active sites are monitored throughout the year by the Zoning Enforcement Officer and/or Wetlands Agents.	Document Inspections and Actions	Zoning Enforcement Officer, Wetlands Agents	<i>Completed in 2018-Continued throughout permit lifetime.</i>	
4-5 Implement procedure to allow public comment on site development (Ongoing)	Completed	The procedure of which allows for public comment on site development is as follows; dependent on zoning area type or regulations, a public hearing may be posted through newspaper or by public hearing signs. During this public hearing,	Provide an opportunity for public comment/inv olvement.	Town Planner	Completed under previous permit.	Zoning Regulations

		comments or concerns may be voiced on site development.				
4-6 Implement procedure to notify developers about DEEP construction stormwater permit (Ongoing)	Completed	Compliance with the DEEP construction stormwater permit is required through the Town, and is a standard condition of local land use approval. The DEEP permitting requirements are supplied to applicants in a pre- empted application checklist.	Notify developers about DEEP permitting obligations.	Town Planner/Town Engineer	Completed-continued throughout permit lifetime.	

4.2 Describe any Construction Site Runoff Control activities planned for the next year, if applicable.

There are several sites with proposed improvements that will affect stormwater runoff in 2022. The Town will continue to utilize zoning regulations and inspections as a means to ensure BMPs are utilized by site developers.

5. Post-construction Stormwater Management (Section 6(*a*) (5) / page 27)

5.1 BMP Summary

вмр	Status (Complete, Ongoing, In Progress, or Not started)	Activities in current reporting period	Measurable Goal	Department / Person Responsible	Date completed or projected completion date (include the start date for anything that is 'in progress')	Additional details
5-1 Establish and/or update legal authority and guidelines regarding LID and runoff reduction in site development planning (Due 7/1/22)	Completed	All new site development or modification, or other disturbance to an existing development that disturbed 10,000 square feet or more of an area exposed to rainfall is required to maintain a Stormwater Management Plan.	Adopt BMPs for any activity, operation, or facility which may cause or contribute to the pollution or contamination of stormwater, the storm drain system, or waters of the U.S.	Town Planner	Completed	
5-2 Enforce LID/runoff reduction requirements for development and redevelopment projects (Due 7/1/22)	Ongoing	Adopted Zoning Regulations and current Subdivision Regulations incorporate provisions for narrow travel-way widths, alternative cul-de-sac configurations, permeable pavers, and utilizing ditches for stormwater conveyance. These regulations also allow for the permanent reduction of required parking.	Enforce regulations and guidelines of LID and runoff reductions.	Town Planner	In progress- Started in 2021 and to be adopted 2022- 2023.	
5-3 Identify retention and detention ponds in priority areas (Due 7/1/20)	Ongoing	The Town is currently working towards compiling a complete list of retention and detention basins, as well as dry wells. Atlas will then convert this data into a GIS stormwater mapping software.	Compile a list and complete mapping of Town-owned detention basins.	Town Engineer/Director of Public Works	In Progress- Started 2021	
5-4 Implement long- term maintenance plan for stormwater basins and treatment structures (Ongoing)	Ongoing	The Town is currently working with Atlas to develop and implement inspections of stormwater basins and treatment structures, and to perform maintenance as needed.	Annually inspect and maintain facilities.	Town Engineer/Director of Public Works	In progress- Started July 1 st , 2019.	

5-5 DCIA mapping (Due 7/1/20)	Completed	DCIA for the Town was calculated with the assistance of Nathan L. Jacobson & Associates. Atlas has mapped the DCIA areas.	Provide an understanding of the Town's overall DCIA as related to the MS4 system.	Town Engineer, Director of Public Works, Town Planner, Atlas	Completed in December 2021	
5-6 Address post- construction issues in areas with pollutants of concern	Ongoing through life of permit	It is planned to implement that in post- construction areas, if erosion or high accumulation of sedimentation are found during annual inspections conducted under the long-term post-construction maintenance plan, the Town will prioritize these areas for DCIA retrofit projects.	Address post- construction areas where erosion or high accumulation of sedimentation are found during annual inspections.	Town Engineer, Director of Public Works, Town Planner	Ongoing-Started in 2018	The Stormwater Retrofit Program was drafted in late 2021, and is continuously updated as information is gathered/retrofits are put in place. This Retrofit Program will help the Town address areas with pollutants of concern.

5.2 Describe any Post-Construction Stormwater Management activities planned for the next year, if applicable.

- 1. Develop process for annual inspections of Post-Construction Stormwater Management activities.
- 2. Develop and implement the monitoring, cleaning, and repairing of settling/silt basins, catch basins, outfalls, swales, etc.

5.3 Post-Construction Stormwater Management reporting metrics

For details on this requirement, visit <u>https://nemo.uconn.edu/ms4/tasks/post-construction.htm</u>. Scroll down to the DCIA section.

Metrics						
Baseline (2021) Directly Connected Impervious Area (DCIA)	32.14					
DCIA disconnected (redevelopment plus retrofits)	TBD					
Retrofit projects completed	TBD					
DCIA disconnected	TBD					
Estimated cost of retrofits	TBD					
Detention or retention ponds identified	7 /~7 total (TBD)					

5.4 Briefly describe the method to be used to determine baseline DCIA.

The DCIA Mapping was conducted in substantial accordance with the methodologies presented in the October 25, 2017 UConn CLEAR Webinar, entitled "CT MS4 Mapping Details, Clarifications and Tools", the October 19, 2018 UConn CLEAR Workshop entitled "CT MS4 Mapping Workshop", as well as information contained in the EPA reference entitled "Estimating Change in Impervious Area (IA) and Directly Connected Impervious Area (DCIA) for Massachusetts Small MS4 Permit utilizing Sutherland equations".

The DCIA computations were prepared utilizing Connecticut Environmental Conditions Online MS4 base mapping prepared by UConn CLEAR.

Impaired waters were determined from the report entitled "2018 Integrated Water Quality Report", dated August 01, 2019, prepared by the State of Connecticut Department of Energy and Environmental Protection.

The method to determine the 2012 baseline DCIA was to first compile the CT DEEP drainage basin characteristics in a Microsoft Excel spreadsheet. Information on the Connecticut Environmental Conditions Online MS4 Mapping was used to determine the impervious area breakdown as Buildings, Roads, and Other. For CT DEEP drainage basins that fell in two (2) or more municipalities, the advanced mapping tab of Connecticut Environmental Conditions Online was used to determine the applicable town CT DEEP basin area. It was assumed that the entire drainage basin characteristics were directly proportional to the applicable town CT DEEP drainage basin area.

In that ConnDOT has a MS4 Stormwater Program which applies to state owned roads and facilities of which the town has no control over, it was decided that the impervious state road area would be determined and deducted from the total impervious road area for each CT DEEP drainage basin, as the impervious road areas associated with state highways and facilities constitutes a considerable portion of the total town impervious road area.

The ConnDOT state highway, parking lot, and facility impervious road areas were then determined for each CT DEEP drainage basin. The ConnDOT state highway, parking lot, and facility impervious road areas were then deducted from the total town impervious road area to determine a town-owned impervious road area for each CT DEEP drainage basin. Subsequent to the above deduction, the total impervious area in acres and percentage was then recomputed for each CT DEEP drainage basin.

The DCIA formula for each of four development types was then utilized to compute the DCIA. The impervious area in acres was assigned to each of the four Sutherland equations, which were modified for the northeastern United States. The Sutherland equation to be utilized was determined using the following methodology:

For impervious percentage less than 6%:

100% of the impervious area was assigned to the slight connectivity Sutherland Equation where DCIA% = 0.01*(IA%)2.0

For an impervious area between 6% and 12 %:

50% of the area was assigned to the partial connectivity Sutherland Equation where DCIA% = 0.04*(IA%)1.7

and

50% was assigned to the average connectivity Sutherland Equation where DCIA% = 0.10*(IA%)1.5

For an impervious area between 12% and 18 %:

50% of the area was assigned to the average connectivity Sutherland Equation where DCIA% = 0.10*(IA%)1.5

and

50% was assigned to the high connectivity Sutherland Equation where DCIA% = 0.40*(IA%)1.2

For an impervious area of greater than 18 %:

100% of the area was assigned to the high connectivity Sutherland Equation where DCIA% = 0.40*(IA%)1.2

The DCIA for each CT DEEP drainage basin was then summed to determine the entire town DCIA. Subsequent to completion of 2012 Baseline DCIA computations, UConn CLEAR Mapping, available on Connecticut Environmental Conditions Online (CT ECO), was revised to separate road impervious area into State Road Impervious Area (Acres) and Town Road Impervious Area (Acres).

The original 2012 Baseline DCIA computations were revised utilizing the UConn CLEAR State Road Impervious Area (Acres) and Town Road Impervious Area (Acres).

6. Pollution Prevention/Good Housekeeping (Section 6(*a*) (6) / page 31)

6.1 BMP Summary

вмр	Status (Complete, Ongoing, In Progress, or Not started)	Activities in current reporting period	Measurable Goal	Department / Person Responsible	Date completed or projected completion date (include the start date for anything that is 'in progress')	Additional details
6-1 Develop/implement formal employee training program (Ongoing)	Completed Annually	Meetings and correspondence were held over the course of the year with Town employees pertaining to the MS4 permit. During these meetings/correspondence, discussions were had on stormwater management procedures, spill controls, etc.	Eliminate non- stormwater discharges into the storm sewers.	Director of Public Works, Town Planner, Town Engineer, Fire Marshall	Completed Annually.	In April of 2022, Atlas completed a training of on the SWPPP for the Town DPW, as well as the MS4 Permit.
6-2 Implement MS4 property and operations maintenance (Ongoing)	Ongoing through life of permit.	The Public Works maintains outdoor maintenance at the Town's parks, school grounds, and all other Town-owned land. The Highway Division manages roads, including maintenance, resurfacing, drainage repairs, signage, winter plowing, street sweeping, etc.	Eliminates/minimizes spills and/or pollutant releases to the environment and navigable waterways.	Director of Public Works	Ongoing- Started in 2018.	Several dog waste stations have been installed in parks, along trails, and public places throughout the Town. The Town maintenance staff regularly empties and maintains the pet waste cans. Signs related to pet waste and waterfowl have been erected in parks, playgrounds, and along trails.
6-3 Implement coordination with interconnected MS4s	Ongoing	Atlas has assisted the Town in coordinating between the CTDOT and neighboring municipalities on interconnected MS4s. Currently, 11 interconnections with the CTDOT have been identified and mapped.	Update GIS system with interconnected locations.	Town Engineer/Atlas	Ongoing	

6-4 Develop/implement program to control other sources of pollutants to the MS4	Ongoing	The Town utilizes annual training, a plan of action developed with Atlas, as well as BMPs in reducing other possible pollutants to the MS4.	Reducing other possible pollutants to the MS4.	Land Use Commission/Department of Public Works	Ongoing- Started in 2021	A plan of action for emergency spills has been created, and is as follows: the Town will immediately notify Atlas of a spill. Atlas will provide spill response and guidance, including but not limited to coordinating the elimination of any spill flow to navigable waterways, spill cleanup, reporting, etc.
6-5 Evaluate additional measures for discharges to impaired waters*	Ongoing through life of permit.	Wet weather sampling events have been conducted, and priority outfalls were identified throughout the Town. Dry weather inspections are continuing for the entirety of the Town. As catchments are investigated, the Town will coordinate with Atlas on future measures pertaining to the reduction of bacteria discharge to impaired waters.	Pending further investigations create a program or plan of action to reduce bacterial discharge to impaired waters.	Director of Public Works, Town Engineer, Farmington River Watershed Association	Ongoing	Based on wet-and-dry weather testing, the Town will implement additional measures including but not limited to a retrofit program or source management to correct the problem at municipally owned or operated facilities, as well as IDDEs, where applicable.
6-6 Track projects that disconnect DCIA (Ongoing)	Ongoing	A Stormwater Retrofit Program has been drafted, and will be utilized as a method of tracking future DCIA disconnects.	Track DCIA disconnects.	Director of Public Works, Town Engineer	Ongoing- Started in 2021	The Town will utilize the Impervious Cover Tracking Sheet created by NEMO. This will allow the Town to track Project information, new developments, redevelopment, retrofits, changes in impervious cover, and cumulative totals. A Draft Stormwater Retrofit Program is located in Appendix IV of the 2021 Annual Report.

6-7 Implement infrastructure repair/rehab program (Due 7/1/21)	Ongoing through life of permit.	 The Town's method for identifying MS4 infrastructure in need of repair or rehab is as follows: An annual inspection of basins; Rehabilitation work on roadways associated with drainage and paving work; Notification from Town residents, and follow- up basin inspections. 	Reduce/eliminate causes or contributions of pollution or contamination of stormwater, the storm drain system, or waters of the U.S.	Director of Public Works	Ongoing- Started in 2021	The Town has pursued funding for storm drainage improvements that may need to be completed.
6-8 Develop/implement plan to identify/prioritize retrofit projects (Due 7/1/20)	Ongoing	A Stormwater Retrofit Program has been drafted. Prioritized areas and/or sites were identified based off DCIA calculations, impaired waterbodies, current stormwater infrastructure, and the MEP of the Town.	Develop retrofit projects.	Director of Public Works.	Ongoing- Started in 2021	
6-9 Implement retrofit projects to disconnect 2% of DCIA (Due 7/1/22)	Ongoing	As Retrofit Projects are identified, the Town will utilize the Impervious Cover Tracking Sheet to track and work towards disconnecting 2% of DCIA, or the MEP of the Town.	Track and reduce DCIA impacts.	Director of Public Works	Ongoing- Started in 2021	
6-10 Develop/implement street sweeping program (Ongoing)	Completed	All Town-owned parking lots and streets are annually swept.	Track swept lane miles and reduce pollutants to the MS4 system.	Director of Public Works.	Completed in 2017-Ongoing throughout permit lifetime.	
6-11 Develop/implement catch basin cleaning program (Ongoing)	Completed	The Town's basin cleaning program is as follows: A yearly bid is put forth to contractors, providing a list of catch basins to be cleaned. A daily account of the total basins cleaned, as well as the weight of the material removed from the basins is required. All collected material is tested, and then disposed of at Canton Village Construction Company.	Track material usage, and update plan as needed.	Director of Public Works	Completed in 2017-ongoing throughout permit lifetime.	Approximately 25% of the Town's catch basins are cleaned annually.

6-12 Develop/implement snow management practices (Due 7/1/18)	Completed	The Town maintains records of applications of sand, anti-icing, or deicing chemicals utilized on an annual basis.	Track material usage and update plan as needed.	Director of Public Works	Completed Annually.	The Town has ceased to utilize road sand during winter road applications. Roadway de-icing and anti-icing procedures are
practices (Due 7/1/18)						utilized to minimize
						discharge.

6.2 Describe any Pollution Prevention/Good Housekeeping activities planned for the next year, if applicable.

1. General outfall inspections are to be performed throughout the year, with support from Atlas.

2. Training to applicable employees will be completed.

3. Street sweeping and basin cleanings will continue in 2023.

6.3 Pollution Prevention/ Good Housekeeping reporting metrics

Metrics	
Employee training provided for key staff	April 2022
Street sweeping	
Curb miles swept	144
Volume (or mass) of material collected	295 tons
Catch basin cleaning	
Total catch basins in priority areas (value will be less than or equal to total catch basins town or institution-wide)	714
Total catch basins town- (or institution-) wide	1,648
Catch basins inspected	550
Catch basins cleaned	200
Volume (or mass) of material removed from all catch basins	150 tons
Volume removed from catch basins to impaired waters (if known)	TBD
Snow management	
Type(s) of deicing material used	Cargill – Clear Land Enhanced Deicer
Total amount of each deicing material applied	2011 tons
Type(s) of deicing equipment used	Truck Spreaders
Lane-miles treated (A lane-mile is a mile of roadway in a single driving lane)	144 miles
Snow disposal location	Mills Pond Park – Parking Area
Staff training provided on application methods & equipment	Yes / dates: December 2022
Municipal turf management program actions (for permittee properties in basins with N/P	impairments)

Reduction in application of fertilizers (since start of permit)	500 lbs.			
Reduction in turf area (since start of permit)	1 acres			
Lands with high potential to contribute bacteria (dog parks, parks with open water, & sites with failing septic systems)				
Cost of mitigation actions/retrofits	TBD			

6.4 Catch basin cleaning program

Provide any updates or modifications to your catch basin cleaning program.

The Town of Canton has found that the current catch basin cleaning program to be more than adequate. Documentation of basins cleaned, amount of material removed and laboratory-testing parameters is well organized, and provides the Town with a clear focus on priority basins to be cleaned in the next yearly cleaning.

6.5 Retrofit program

Briefly describe the Retrofit Program identification and prioritization process, the projects selected for implementation, the rationale for the selection of those projects and the total DCIA to be disconnected upon completion of each project. (Due 7/1/20)

The Stormwater Retrofit Program was drafted by the Town and Atlas in 2021. The Program was designed to provide guidance on implementing LID, runoff reduction measures, or other means to disconnect or improve stormwater quality. To meet the 2% MEP disconnection goal, DCIA calculations, Urbanized areas, Impaired Waterbodies, and Catchment Rankings were utilized in identifying and prioritizing areas and/or projects to be selected for retrofits.

DCIA by Catchment was identified utilizing the following formulas:

High Connectivity DCIA%=0.4*(IA %)^1.2 Directly Connected Area= (DCIA)(IC Acres)

Average Connectivity DCIA%=0.1*(IA%)^1.5 Directly Connected Area= (DCIA)(IC Acres)

Partial Connectivity DCIA%=0.04*(IA%)^1.7 Directly Connected Area= (DCIA)(IC Acres)

Slight Connectivity DCIA%=0.01*(IA%)^2.0 Directly Connected Area= (DCIA)(IC Acres)

The Average Connectivity calculation was utilized in assessing the Town's DCIA connectivity, based on the majority of land use defined as agricultural and/or rural, minor residential communities, and minor-to-moderate commercial or industrialized areas. Based on the Average Connectivity calculations for each catchment, no catchments were identified with a connectivity of 11% or greater.

Catchments were then prioritized utilizing the total urbanized area per catchment. Atlas was provided with a shapefile of the 2010 Urbanized Areas for the Town from the 2010 Census or Urban Classifications, which was imported into ArcGIS for calculation purposes. Utilizing the Overlay-Intersect Tool, Atlas was able to extract the total Urbanized Area acreage per catchment, and then calculate the Urbanized area percentage per catchment utilizing the following formula:

Urbanized Area (Ac.)/Basin Total Acreage*100

Based on these calculations, 25 catchments were identified with Urbanized Areas.

Four (4) catchments containing impaired waterbodies were identified for the Town.

Catchment Priority Rankings were conducted for all Sub-Basins in the Town. Multiple factors were taken into consideration when scoring each catchment, including but not limited to DCIA calculations, previous screening results, age of development/structures, density of generating sites, nearby sewer repairs, urbanized areas, and impaired waterbodies. 29 catchments were identified as Problem or High Priority.

Specific criteria was utilizing in defining priority areas for the implementation of non-municipal retrofit projects. The criteria utilized in defining priority areas of non-municipal retrofit projects included High or Problem catchment priority rankings, catchments containing an impaired waterbody, and catchments identified with an urbanized area. Utilizing ArcGIS, Atlas extracted catchments where two (2) or more of the aforementioned criteria were found. Community outreach or project redevelopment is encouraged in these defined catchments.

Municipal-owned retrofit projects were identified for several schools, and other municipal-owned sites such as the Fire Department, Town Hall, etc. These locations were selected based on location and plausibility of future disconnects. Refer to the Stormwater Retrofit Program for further information on these projects.

Describe plans for continuing the Retrofit program and how to achieve a goal of 1% DCIA disconnection annually in future years. (Due 7/1/22)

The Stormwater Retrofit Program is designed to comply with *Section (6) (B) (ii)* of the CTDEEP 2017-2022 MS4 Permit. The Town of Canton will work towards disconnecting existing DCIA. The initial focus of the Stormwater Retrofit Program will first be applied to Town-owned properties, parks, and other facilities, followed by a focus of nonmunicipal facilities, parks, communities, or other redevelopments. Progress towards the DCIA disconnects will be tracked and continuously updated, with a goal to disconnect one percent (1%) of DCIA or to the MEP each year following the fifth year of the MS4 permit.

Part II: Impaired waters investigation and monitoring

1. Impaired waters investigation and monitoring program

For details on this requirement, visit <u>https://nemo.uconn.edu/ms4/tasks/monitoring.htm</u>. Refer to the yellow column of the Monitoring comparison chart and the Impaired waters monitoring flowchart.

1.1 Indicate which stormwater pollutant(s) of concern occur(s) in your municipality or institution. This data is available on the MS4 map viewer: http://s.uconn.edu/ctms4map.

Nitrogen/ Phosphorus 🗌	Bacteria 🔀	Mercury	Other Pollutant of Concern	_
------------------------	------------	---------	----------------------------	---

1.2 Describe program status

Discuss 1) the status of monitoring work completed, 2) a summary of the results and any notable findings, and 3) any changes to the Stormwater Management Plan based on monitoring results.

The Town of Canton, with the assistance of Atlas, has completed all dry weather inspections and wet weather sampling at outfalls to impaired waterbodies. Dry weather screening of 98 outfalls throughout the Town were completed in 2022. These screenings documented the condition of the outfalls, erosion control, material, subtype, and diameter of the outfalls. The condition and erosion control of these outfalls and/or surrounding areas were ranked with the following descriptors; Excellent, Good, Fair, and Poor. Outfalls found with poor to fair conditions and/erosion controls were recommended for repair or implementation of additional erosion controls. Refer to **Attachment II** for the documented dry weather screenings.

Dry weather inspections throughout the entirety of the Town will continue into the following year, to be conducted again in the spring., Further investigations into SSOs is necessary to make determinations on whether the bacterial impairments are the results of IDDE or natural background conditions for outfalls to impaired waterbodies. Changes to the Stormwater Management Plan are not recommended at this time.

Wet weather sampling was conducted at six (6) priority outfalls, and analyzed for E.coli. All samples collected indicated bacteria results above criteria. Sample results were reported at levels higher than the previous year for E. Coli at all priority outfalls. Samples were also collected by the Farmington River Watershed Association at twelve outfalls. Sampling parameters varied, but included bacteria, chlorine, and other nutrients. Of these twelve outfalls, five (5) were identified as discharging to an impaired waterbody. The twelve outfalls have been flagged for follow-up investigation based on analytical results.

2. Screening data for outfalls to impaired waterbodies (Section 6(i) (1) / page 41)

2.1 Screening data

Complete the table below to report data for any wet weather sampling completed for MS4 outfalls that discharge directly to a stormwater-impaired waterbody during the reporting period. For details on this requirement, visitwww.nemo.uconn.edu/ms4/tasks/monitoring.htm. Refer to the yellow column of the Monitoring comparison chart and the Impaired waters monitoring flowchart.

Each Annual Report will add on to the previous year's data showing a cumulative list of sampling data. You may also attach an excel spreadsheet with the same data rather than copying it into this table. If you do attach a spreadsheet, please write "See Attachment" below.

Outfall Latitude / Sample P ID Longitude date B p c		Parameter (Nitrogen, Phosphorus, Bacteria, or Other pollutant of concern)	Results	Name of Laboratory (if used)	Follow- up required? *	
OF-206	41.865117/ -72.902721	6/14/2021	Bacteria	- E. coli 5,480 col/100ml - T Coliform >24,200 col/100ml	Phoenix Environmental Laboratories	Yes
OF-105	41.864327/ -72.911845	6/14/2021	Bacteria	-E.coli 2,280 col/100ml -T Coliform >24,200 col/100ml	Phoenix Environmental Laboratories	Yes
OF-103	41.864326/ -72.911968	6/14/2021	Bacteria	No discharge.	Phoenix Environmental Laboratories	Yes
OF-104	41.864327/ -72.911845	6/14/2021	Bacteria	-E.coli 15,500 col/100ml -T Coliform > 24,200 col/100ml	Phoenix Environmental Laboratories	Yes
OF-108	41.856804/ -72.915978	6/14/2021	Bacteria	-E.coli 1,970 col/100ml -T Coliform >24,200 col/100ml	Phoenix Environmental Laboratories	Yes
OF-107	41.856826/ -72.915981	6/14/2021	Bacteria	-E.coli 2,060 col/100ml -T Coliform > 24,200 col/100ml	Phoenix Environmental Laboratories	Yes
OF-109	41.855805/ -72.921108	6/14/2021	Bacteria	-E.coli 275 col/100ml -T Coliform > 24,200 col/100ml	Phoenix Environmental Laboratories	Yes
OF-110	41.856027/ -72.920136	6/14/2021	Bacteria	-E.coli 988 col/100ml -T Coliform >24,200 col/100ml	Phoenix Environmental Laboratories	Yes
OF-40	41.840474/ -72.924501	6/14/2021	Bacteria	-E.coli 24,110 col/100ml -T Coliform > 24,200 col/100ml	Phoenix Environmental Laboratories	Yes
OF-39	41.840631/ -72.924348	6/14/2021	Bacteria	-E.coli 933 col/100ml -T Coliform > 24,200 col/100ml	Phoenix Environmental Laboratories	Yes
OF-104	41.864327/ -72.911845	9/1/2021	Bacteria	-E.coli 3,080 col/100ml -T Coliform > 24,200 col/100ml	Phoenix Environmental Laboratories	Yes
OF-206	41.865117/ -72.902721	9/1/2021	Bacteria	-E.coli 369 col/100ml -T Coliform > 24,200 col/100ml	Phoenix Environmental Laboratories	Yes
OF-40	41.840474/ -72.924501	9/1/2021	Bacteria	-E.coli 120 col/100ml -T Coliform > 24,200 col/100ml	Phoenix Environmental Laboratories	Yes
OF-105	41.864327/ -72.911845	9/1/2021	Bacteria	-E.coli 602 col/100ml -T Coliform >24,200 col/100ml	Phoenix Environmental Laboratories	Yes
OF-107	41.856826/ -72.915981	9/1/2021	Bacteria	-E.coli 556 col/100ml -T Coliform > 24,200 col/100ml	Phoenix Environmental Laboratories	Yes
OF-108	41.856804/ -72.915978	9/1/2021	Bacteria	-E.coli 905 col/100ml -T Coliform > 24,200 col/100ml	Phoenix Environmental Laboratories	Yes
				2022		
OF-40	41.840474/ -72.924501	8/26/2022	Bacteria	-E. Coli 5,170 MPN/100 mls -T Coliform > 24,200 MPN/100mls	Phoenix Environmental Laboratories	Yes

OF-104	41.864327/ -72.911845	8/26/2022	Bacteria	-E.coli 15,500 MPN/100 mls -T Coliform >24,200	Phoenix Environmental Laboratories	Yes
OF-105	41.864327/ -72.911845	8/26/2022	Bacteria	MPN/100mls -E. Coli 3,450 MPN/100 mls -T Coliform > 24,200 MPN/100mls	Phoenix Environmental Laboratories	Yes
OF-107	41.856826/ -72.915981	9/22/2022	Bacteria	-T Coliform >24,200 MPN/100 mls MPN/100mls MPN/100mls		Yes
OF-108	41.856804/ -72.915978	9/22/2022)/22/2022 Bacteria -E. Coli 7,270 MPN/100 mls F		Phoenix Environmental Laboratories	Yes
OF-206	41.865117/ -72.902721	8/26/2022	Bacteria	-E. Coli > 24,200 MPN/100mls -T Coliform > 24,200 MPN/100mls	Phoenix Environmental Laboratories	Yes
		6/6/2022	Bacteria	Refer to Attachment IV for analytical data.	Unknown	Yes
		6/20/2022	Bacteria	Refer to Attachment IV for analytical data.	Unknown	Yes
		6/21/2022	Bacteria, Nutrients	Refer to Attachment IV for analytical data.	Unknown	No
		6/22/2022	Nutrients	Refer to Attachment IV for analytical data.	Unknown	No
СВ- 41.858	41.85866/	7/11/2022	Bacteria	Refer to Attachment IV for analytical data.	Unknown	Yes
2330	-72.91343	7/19/2022	Bacteria	Refer to Attachment IV for analytical data.	Unknown	Yes
		7/25/2022	Bacteria	Refer to Attachment IV for analytical data.	Unknown	Yes
		8/8/2022	Bacteria	Refer to Attachment IV for analytical data.	Unknown	Yes
		8/22/2022	Bacteria, Nutrients	Refer to Attachment IV for analytical data.	Unknown	Yes
		9/7/2022	Bacteria	Refer to Attachment IV for analytical data.	Unknown	Yes
		6/6/2022	Bacteria	Refer to Attachment IV for analytical data.	Unknown	Yes
		6/20/2022	Bacteria	Refer to Attachment IV for analytical data.	Unknown	Yes
		6/21/2022	Nutrients	Refer to Attachment IV for analytical data.	Unknown	No
		6/22/2022	Nutrients	Refer to Attachment IV for analytical data.	Unknown	No
CB-28	41.836164/ -72.929891	7/1/2022	Bacteria	Refer to Attachment IV for analytical data.	Unknown	Yes
		7/25/2022	Bacteria	Refer to Attachment IV for analytical data.	Unknown	Yes
		8/8/2022	Bacteria	Refer to Attachment IV for analytical data.	Unknown	Yes
		8/22/2022	Bacteria, Nutrients	Refer to Attachment IV for analytical data.	Unknown	Yes
		9/7/2022	Bacteria	Refer to Attachment IV for analytical data.	Unknown	Yes
CB-	41.84525/	6/6/2022	Bacteria	Refer to Attachment IV for	Unknown	Yes

		6/21/2022	Bacteria, Nutrients	Refer to Attachment IV for analytical data.	Unknown	Yes
		7/11/2022	Bacteria	Refer to Attachment IV for analytical data.	Unknown	Yes
		7/25/2022	Bacteria	Refer to Attachment IV for analytical data.	Unknown	Yes
		8/8/2022	Bacteria	Refer to Attachment IV for analytical data.	Unknown	Yes
		8/22/2022	Bacteria, Nutrients	Refer to Attachment IV for analytical data.	Unknown	Yes
		9/7/2022	Bacteria	Refer to Attachment IV for analytical data.	Unknown	Yes
		5/27/2022	Chlorine	Refer to Attachment IV for analytical data.	Unknown	Yes
		6/6/2022	Bacteria	Refer to Attachment IV for analytical data.	Unknown	Yes
		6/20/2022	Bacteria, Nutrients	Refer to Attachment IV for analytical data.	Unknown	Yes
		6/22/2022	Chlorine	Refer to Attachment IV for analytical data.	Unknown	Yes
		7/11/2022	Bacteria	Refer to Attachment IV for analytical data.	Unknown	Yes
CB-	41.85866/	7/19/2022	Chlorine	Refer to Attachment IV for analytical data.	Unknown	Yes
3220	-72.91343	7/25/2022	Bacteria	Refer to Attachment IV for analytical data.	Unknown	Yes
		8/8/2022	Bacteria	Refer to Attachment IV for analytical data.	Unknown	Yes
		8/16/2022	Chlorine	Refer to Attachment IV for analytical data.	Unknown	Yes
		8/22/2022	Bacteria, Nutrients	Refer to Attachment IV for analytical data.	Unknown	Yes
		9/7/2022	Bacteria	Refer to Attachment IV for analytical data.	Unknown	Yes
		11/1/2022	Chlorine	Refer to Attachment IV for analytical data.	Unknown	Yes
		6/6/2022	Bacteria	Refer to Attachment IV for analytical data.	Unknown	Yes
		6/20/2022	Bacteria, Nutrients	Refer to Attachment IV for analytical data.	Unknown	Yes
		7/11/2022	Bacteria	Refer to Attachment IV for analytical data.	Unknown	Yes
CB- 4140	41.86497/ -72.90848	7/25/2022	Bacteria	Refer to Attachment IV for analytical data.	Unknown	Yes
		8/8/2022	Bacteria	Refer to Attachment IV for analytical data.	Unknown	Yes
		8/22/2022	Bacteria, Nutrients	Refer to Attachment IV for analytical data.	Unknown	Yes
		9/7/2022	Bacteria	Refer to Attachment IV for analytical data.	Unknown	Yes

Follow-up investigation required (last column) if the following pollutant thresholds are exceeded:

Pollutant of concern	Pollutant threshold
Nitrogen	Total N > 2.5 mg/l
Phosphorus	Total P > 0.3 mg/l

Bacteria (fresh waterbody)	 E. coli > 235 col/100ml for swimming areas or 410 col/100ml for all others Total Coliform > 500 col/100ml
Bacteria (salt waterbody)	• Fecal Coliform > 31 col/100ml for Class SA and > 260 col/100ml for Class SB
	 Enterococci > 104 col/100ml for swimming areas or 500 col/100 for all others
Other pollutants of concern	Sample turbidity is 5 NTU > in-stream sample

3. Follow-up investigations (Section 6(i) (1) (D) / page 43)

Provide the following information for outfalls exceeding the pollutant threshold.

Outfall ID	Status of drainage area investigation	Control measure to address impairment
All above	Investigations are being conducted on the	Potential measures that may be used in addressing bacterial
listed outfalls	surrounding drainage area, with a focus on surrounding runoff from agricultural land, septic repairs and failures, as well as SVFs.	impairments include aquatic vegetative buffer and control runoff measures implemented. Discussions are underway within the Town on how to address potential septic failures or repairs at privately owned properties.

4. Prioritized outfall monitoring (Section 6(i) (1) (D) / page 43)

Once outfall sampling has been completed for at least 50% of outfalls to impaired waters, identify 6 of the highest contributors of any pollutants of concern. Begin monitoring these outfalls on an annual basis by July 1, 2021. You may also attach an excel spreadsheet with the same data rather than copying it to this table. If you do attach a spreadsheet, please write "See Attachment" below.

Outfall	Latitude / Longitude	Sample Date	Parameter(s)	Results	Name of Laboratory (if used)
OF-104	41.864327/-72.911845	6/14/2021	Bacteria	-E.coli 15,500 col/100ml	Phoenix Environmental
				-T Coliform >24,200 col/100ml	Laboratories
OF-206	41.865117/-72.902721	6/14/2021	Bacteria	- E. coli 5,480 col/100ml	Phoenix Environmental
				- T Coliform >24,200 col/100ml	Laboratories
OF-40	41.840474/-72.924501	6/14/2021	Bacteria	-E.coli 24,110 col/100ml	Phoenix Environmental
				-T Coliform >24,200 col/100ml	Laboratories
OF-105	41.864327/-72.911845	6/14/2021	Bacteria	-E.coli 2,280 col/100ml	Phoenix Environmental
				-T Coliform >24,200 col/100ml	Laboratories
OF-107	41.856826/-72.915981	6/14/2021	Bacteria	-E.coli 2,060 col/100ml	Phoenix Environmental
				-T Coliform >24,200 col/100ml	Laboratories
OF-108	41.856804/-72.915978	6/14/2021	Bacteria	-E.coli 1,970 col/100ml	Phoenix Environmental
				-T Coliform >24,200 col/100ml	Laboratories
OF-104	41.864327/-72.911845	9/1/2021	Bacteria	-E.coli 3,080 col/100ml	Phoenix Environmental
				-T Coliform >24,200 col/100ml	Laboratories
OF-206	41.865117/-72.902721	9/1/2021	Bacteria	-E.coli 369 col/100ml	Phoenix Environmental
				-T Coliform >24,200 col/100ml	Laboratories
OF-40	41.840474/-72.924501	9/1/2021	Bacteria	-E.coli 120 col/100ml	Phoenix Environmental
				-T Coliform >24,200 col/100ml	Laboratories
OF-105	41.864327/-72.911845	9/1/2021	Bacteria	-E.coli 602 col/100ml	Phoenix Environmental
				-T Coliform >24,200 col/100ml	Laboratories
OF-107	41.856826/-72.915981	9/1/2021	Bacteria	-E.coli 556 col/100ml	Phoenix Environmental
				-T Coliform >24,200 col/100ml	Laboratories
OF-108	41.856804/-72.915978	9/1/2021	Bacteria	-E.coli 905 col/100ml	Phoenix Environmental
				-T Coliform >24,200 col/100ml	Laboratories
			202	2	
OF-40	41.840474/-72.924501	8/26/2022	Bacteria	-E. Coli 5,170 MPN/100 mls	Phoenix Environmental
				-T Coliform > 24,200 MPN/100mls	Laboratories
OF-104	41.864327/-72.911845	8/26/2022	Bacteria	-E.coli 15,500 MPN/100 mls	Phoenix Environmental
				-T Coliform > 24,200 MPN/100mls	Laboratories

OF-105	41.864327/-72.911845	8/26/2022	Bacteria	-E. Coli 3,450 MPN/100 mls -T Coliform >24,200 MPN/100mls	Phoenix Environmental Laboratories
OF-107	41.856826/-72.915981	9/22/2022	Bacteria	-E. Coli 10,500 MPN/100 mls -T Coliform >24,200 MPN/100mls	Phoenix Environmental Laboratories
OF-108	41.856804/-72.915978	9/22/2022	Bacteria	-E. Coli 7,270 MPN/100 mls -T Coliform >24,200 MPN/100mls	Phoenix Environmental Laboratories
OF-206	41.865117/-72.902721	8/26/2022	Bacteria	-E. Coli > 24,200 MPN/100mls -T Coliform >24,200 MPN/100mls	Phoenix Environmental Laboratories

Part III: Additional IDDE Program Data

1. Assessment and Priority Ranking of Catchments data (Appendix B (A) (7) (c) / page 5)

Provide a list of all catchments with ranking results (DEEP basins may be used instead of manual catchment delineations).

1. Catchment ID (DEEP Basin ID)	2. Category	3. Rank
4309-00-1	Low Priority	4
4319-11-1	Low Priority	4
4309-01-1	Problem	7
4309-02-1	Problem	8
4309-00-2-R1	Low Priority	5
4309-00-2-R2	Problem	6
4308-19-2-R1	Low Priority	2
4308-18-1	Low Priority	5
4309-03-1	Problem	6
4318-00-1	Low Priority	4
4308-18-2-R1	Low Priority	1
4309-05-1	Problem	6
4318-04-1-L1	Problem	9
4309-04-1	High Priority	11
4300-14-1	Problem	7
4309-00-2-R4	High Priority	14
4318-04-1	Low Priority	1
4308-00-2-R1	Exempt	0
4309-00-2-R3	Low Priority	4
4300-00-4+R6	Low Priority	2
4317-00-1	Problem	6
4300-15-1	High Priority	12
4312-01-1	High Priority	10
4300-00-4+R7	Exempt	0
4309-00-2-R5	High Priority	16
4300-16-1	Problem	8
4300-00-4+R8	Low Priority	5
4312-00-1	Problem	11
4300-00-4+R9	Problem	7
4300-00-4+R10	High Priority	10
4300-18-1-L1	High Priority	14
4310-00-3-L2	Problem	9
4310-00-3-R5	Low Priority	4
4312-00-2-L2	High Priority	14
4300-17-1	High Priority	11

4300-00-4+R11	High Priority	14
4300-18-1	High Priority	10
4312-00-2-L1	Problem	7
4317-01-1	Problem	7
4300-16-2-R1	High Priority	12
4300-00-4+R12	High Priority	11
4312-02-1	Problem	8

2. Outfall and Interconnection Screening and Sampling data (Appendix B (A)(7)(d) / page 7)

2.1 Dry weather screening and sampling data from outfalls and interconnections

For details on this requirement, visit <u>https://nemo.uconn.edu/ms4/tasks/monitoring.htm</u>. Refer to the blue column of the Monitoring comparison chart and the IDDE baseline-monitoring flowchart.

Provide sample data for outfalls where flow is observed. Only include Pollutant of concern data for outfalls that discharge into stormwater impaired waterbodies. You may also attach an excel spreadsheet with the same data rather than copying it to this table. If you do attach a spreadsheet, please write "See Attachment" below.

Outfall / Interconnection ID	Latitude / Longitude	Screening / sample date	Ammonia	Chlorine	Conductivity	Salinity	E. coli or enterococcus	Surfactants	Water Temp	Pollutant of concern	If required, follow-up actions taken
	-	1	1			2021	1				1
OF-105	41.864327/ -72.911845	4/13/2021	<0.05 mg/L	<0.02 mg/L	54 umhos/cm	<0.5 ppt	E. coli- 845 col/100ml	0.06 mg/L	-	Bacteria	Results of this flow during dry weather indicated a potential bacterial impact; however, further investigation is needed to confirm whether the bacterial impact is naturally occurring.
OF-107	41.856826/ -72.915981	4/13/2021	<0.05 mg/L	<0.02 mg/L	203 umhos/cm	<0.5 ppt	E. coli- 10 col/100ml	<0.06mg/L	-	Bacteria	Results of this dry weather flow are indicative of groundwater influence, and not an Illicit Discharge.
						2022					
OF-26	41.820792/ -72.889877	6/20/2022	<0.05 mg/L	<0.02 mg/L	378 umhos/cm	<0.5 ppt	<10 MPN/100mls	<0.05 mg/L	-	Bacteria	Results of this dry weather flow are indicative of groundwater influence, and not an Illicit Discharge.
OF-192	41.85974/ -72.890135	6/20/2022	<0.05 mg/L	<0.02 mg/L	240 umhos/cm	<0.5 ppt	309 MPN/100mls	<0.05 mg/L	-	Bacteria	Results of this flow during dry weather indicated a potential bacterial impact; however,

					further investigation is needed to confirm whether the bacterial impact is naturally
					occurring.

2.2 Wet weather sample and inspection data

For details on this requirement, visit <u>https://nemo.uconn.edu/ms4/tasks/monitoring.htm</u>. Refer to the green column of the Monitoring comparison chart and the IDDE catchment investigation flowchart.

Provide sample data for outfalls and key junction manholes of any catchment area with at least one System Vulnerability Factor. You may also attach an excel spreadsheet with the same data rather than copying it to this table. If you do attach a spreadsheet, please write "See Attachment" below.

Outfall / Interconnection ID	Latitude / Longitude	Sample date	Ammonia	Chlorine	Conductivity	Salinity	E. coli or Enterococcus	Surfactants	Water Temp	Pollutant of concern
OF-206	41.865117/- 72.902721	9/1/2021			213.9 uS/cm		-E.coli 369 col/100ml		20.2°C	Bacteria
OF-206	41.865117/- 72.902721	8/26/2022			3.2 uS/cm		> 24,200 MPN/100mL		23.7°C	Bacteria
OF-40	41.840474/- 72.924501	6/14/2021			179.8 uS/cm		4,110 MPN/100mL		18°C	Bacteria

1. Catchment Investigation data (Appendix B (A)(7)(e) / page 9)

For details on this requirement, visit www.nemo.uconn.edu/ms4/tasks/monitoring.htm. Refer to the green column of the Monitoring comparison chart and the IDDE catchment investigation flowchart.

3.1 System Vulnerability Factor Summary

For those catchments, being investigated for illicit discharges (i.e. categorized as high priority, low priority, or problem) document the presence or absence of System Vulnerability Factors (SVF). If present, report which SVF's were identified. An example is provided below.

Outfall ID	Receiving Water	System Vulnerability Factors
1	Nepaug River	This outfall was found within 500 ft. of a residential septic failure, and as such, is considered to contribute SVF #12.
2	Nepaug River	This outfall was found within 500 ft. of a residential septic failure, and as such, is considered to contribute SVF #12.
3	Nepaug River	This outfall was found within 500 ft. of a residential septic failure, and as such, is considered to contribute SVF #12.
5	Farmington River	This outfall was found within 500 ft. of a residential septic failure, and as such, is considered to contribute SVF #12.
15	Roaring Brook	This outfall was found within 500 ft. of a residential septic failure, and as such, is considered to contribute SVF #12.
18	Roaring Brook	This outfall was found within 500 ft. of a residential septic failure, and as such, is considered to contribute SVF #12.

19	Farmington River	This outfall was found within 500 ft. of a residential septic failure, and as such, is considered to contribute SVF #12.
20	Farmington River	This outfall was found within 500 ft. of a residential septic failure, and as such, is considered to contribute SVF #12.
21	Farmington River	This outfall was found within 500 ft. of a residential septic failure, and as such, is considered to contribute SVF #12.
22	Farmington River	This outfall was found within 500 ft. of a residential septic failure, and as such, is considered to contribute SVF #12.
23	Farmington River	This outfall was found within 500 ft. of a residential septic failure, and as such, is considered to contribute SVF #12.
23	Farmington River	This outfall was found within 500 ft. of a residential septic failure, and as such, is considered to contribute SVF #12.
25	Farmington River	This outfall was found within 500 ft. of a residential septic failure, and as such, is considered to contribute SVF #12.
26	Farmington River	This outfall was found within 500 ft. of a residential septic failure, and as such, is considered to contribute SVF #12.
40	Farmington River	This outfall was found within 500 ft. of a residential septic failure, and as such, is considered to contribute SVF #12.
40	Farmington River	This outfall was found within 500 ft. of a residential septic failure, and as such, is considered to contribute SVF #12.
42	Farmington River	This outfall was found within 500 ft. of a residential septic failure, and as such, is considered to contribute SVF #12.
43	Farmington River	This outfall was found within 500 ft. of a residential septic failure, and as such, is considered to contribute SVF #12.
44	Farmington River	This outfall was found within 500 ft. of a residential septic failure, and as such, is considered to contribute SVF #12.
46	Farmington River	This outfall was found within 500 ft. of a residential septic failure, and as such, is considered to contribute SVF #12.
52	Farmington River	This outfall was found within 500 ft. of a residential septic failure, and as such, is considered to contribute SVF #12.
53	Farmington River	This outfall was found within 500 ft. of a residential septic failure, and as such, is considered to contribute SVF #12.
54	Farmington River	This outfall was found within 500 ft. of a residential septic failure, and as such, is considered to contribute SVF #12.
56	Farmington River	This outfall was found within 500 ft. of a residential septic failure, and as such, is considered to contribute SVF #12.
58	Farmington River	This outfall was found within 500 ft. of a residential septic failure, and as such, is considered to contribute SVF #12.
59	Farmington River	This outfall was found within 500 ft. of a residential septic failure, and as such, is considered to contribute SVF #12.
61	Roaring Brook	This outfall was found within 500 ft. of a residential septic failure, and as such, is considered to contribute SVF #12.
62	Farmington River	This outfall was found within 500 ft. of a residential septic failure, and as such, is considered to contribute SVF #12.
63	Farmington River	This outfall was found within 500 ft. of a residential septic failure, and as such, is considered to contribute SVF #12.
64	Farmington River	This outfall was found within 500 ft. of a residential septic failure, and as such, is considered to contribute SVF #12.
65	Farmington River	This outfall was found within 500 ft. of a residential septic failure, and as such, is considered to contribute SVF #12.
66	Farmington River	This outfall was found within 500 ft. of a residential septic failure, and as such, is considered to contribute SVF #12.
67	Farmington River	This outfall was found within 500 ft. of a residential septic failure, and as such, is considered to contribute SVF #12.
68	Farmington River	This outfall was found within 500 ft. of a residential septic failure, and as such, is considered to contribute SVF #12.
69	Farmington River	This outfall was found within 500 ft. of a residential septic failure, and as such, is considered to contribute SVF #12.
73	Farmington River	This outfall was found within 500 ft. of a residential septic failure, and as such, is considered to contribute SVF #12.
74	Farmington River	This outfall was found within 500 ft. of a residential septic failure, and as such, is considered to contribute SVF #12.
75	Farmington River	This outfall was found within 500 ft. of a residential septic failure, and as such, is considered to contribute SVF #12.
77	Farmington River	This outfall was found within 500 ft. of a residential septic failure, and as such, is considered to contribute SVF #12.
78	Farmington River	This outfall was found within 500 ft. of a residential septic failure, and as such, is considered to contribute SVF #12.
79	Farmington River	This outfall was found within 500 ft. of a residential septic failure, and as such, is considered to contribute SVF #12.
80	Farmington River	This outfall was found within 500 ft. of a residential septic failure, and as such, is considered to contribute SVF #12.
81	Farmington River	This outfall was found within 500 ft. of a residential septic failure, and as such, is considered to contribute SVF #12.
82	Farmington River	This outfall was found within 500 ft. of a residential septic failure, and as such, is considered to contribute SVF #12.
84	Farmington River	This outfall was found within 500 ft. of a residential septic failure, and as such, is considered to contribute SVF #12.
85	Farmington River	This outfall was found within 500 ft. of a residential septic failure, and as such, is considered to contribute SVF #12.

86	Farmington River	This outfall was found within 500 ft. of a residential septic failure, and as such, is considered to contribute SVF #12
113	Farmington River	This outfall was found within 500 ft. of a residential septic failure, and as such, is considered to contribute SVF #12
114	Farmington River	This outfall was found within 500 ft. of a residential septic failure, and as such, is considered to contribute SVF #12
115	Farmington River	This outfall was found within 500 ft. of a residential septic failure, and as such, is considered to contribute SVF #12
116	Farmington River	This outfall was found within 500 ft. of a residential septic failure, and as such, is considered to contribute SVF #12
117	Farmington River	This outfall was found within 500 ft. of a residential septic failure, and as such, is considered to contribute SVF #12
118	Farmington River	This outfall was found within 500 ft. of a residential septic failure, and as such, is considered to contribute SVF #12
119	Farmington River	This outfall was found within 500 ft. of a residential septic failure, and as such, is considered to contribute SVF #12
120	Farmington River	This outfall was found within 500 ft. of a residential septic failure, and as such, is considered to contribute SVF #12
121	Farmington River	This outfall was found within 500 ft. of a residential septic failure, and as such, is considered to contribute SVF #12
132	Farmington River	This outfall was found within 500 ft. of a residential septic failure, and as such, is considered to contribute SVF #12
133	Farmington River	This outfall was found within 500 ft. of a residential septic failure, and as such, is considered to contribute SVF #12
134	Farmington River	This outfall was found within 500 ft. of a residential septic failure, and as such, is considered to contribute SVF #12
155	Farmington River	This outfall was found within 500 ft. of a residential septic failure, and as such, is considered to contribute SVF #12
156	Farmington River	This outfall was found within 500 ft. of a residential septic failure, and as such, is considered to contribute SVF #12
173	Farmington River	This outfall was found within 500 ft. of a residential septic failure, and as such, is considered to contribute SVF #12
174	Roaring Brook	This outfall was found within 500 ft. of a residential septic failure, and as such, is considered to contribute SVF #12
175	Roaring Brook	This outfall was found within 500 ft. of a residential septic failure, and as such, is considered to contribute SVF #12
190	Roaring Brook	This outfall was found within 500 ft. of a residential septic failure, and as such, is considered to contribute SVF #12
191	Hop Brook	This outfall was found within 500 ft. of a residential septic failure, and as such, is considered to contribute SVF #12
192	Hop Brook	This outfall was found within 500 ft. of a residential septic failure, and as such, is considered to contribute SVF #12
198	Hop Brook	This outfall was found within 500 ft. of a residential septic failure, and as such, is considered to contribute SVF #12
199	Hop Brook	This outfall was found within 500 ft. of a residential septic failure, and as such, is considered to contribute SVF #12
200	Hop Brook	This outfall was found within 500 ft. of a residential septic failure, and as such, is considered to contribute SVF #12
201	Hop Brook	This outfall was found within 500 ft. of a residential septic failure, and as such, is considered to contribute SVF #12
203	Hop Brook	This outfall was found within 500 ft. of a residential septic failure, and as such, is considered to contribute SVF #12
204	Hop Brook	This outfall was found within 500 ft. of a residential septic failure, and as such, is considered to contribute SVF #12
205	Cherry Brook	This outfall was found within 500 ft. of a residential septic failure, and as such, is considered to contribute SVF #12
206	Hop Brook	This outfall was found within 500 ft. of a residential septic failure, and as such, is considered to contribute SVF #12
220	Farmington River	This outfall was found within 500 ft. of a residential septic failure, and as such, is considered to contribute SVF #12
221	Farmington River	This outfall was found within 500 ft. of a residential septic failure, and as such, is considered to contribute SVF #12
222	Farmington River	This outfall was found within 500 ft. of a residential septic failure, and as such, is considered to contribute SVF #12
223	Farmington River	This outfall was found within 500 ft. of a residential septic failure, and as such, is considered to contribute SVF #12
224	Farmington River	This outfall was found within 500 ft. of a residential septic failure, and as such, is considered to contribute SVF #12
225	Nepaug River	This outfall was found within 500 ft. of a residential septic failure, and as such, is considered to contribute SVF #12

The Town of Canton's sanitary sewer is currently managed by the Town of Canton's Water Pollution Control Facility (WPCF). The storm sewer and sanitary sewer have historically been separate, and remain so in the present day. Therefore, SVFs 4, 5, 6, 7, 8, and 9 are not applicable to the Town. Other SVFs are currently under investigation, and will be updated in the next annual report. These investigations include coordination between the WPCF, as well as the Farmington Valley Health District.

Where SVFs are:

- 1. History of SSOs, including, but not limited to, those resulting from wet weather, high water table, or fat/oil/grease blockages.
- 2. Sewer pump/lift stations, siphons, or known sanitary sewer restrictions where power/equipment failures or blockages could readily result in SSOs.
- 3. Inadequate sanitary sewer level of service (LOS) resulting in regular surcharging, customer back-ups, or frequent customer complaints.
- 4. Common or twin-invert manholes serving storm and sanitary sewer alignments.
- 5. Common trench construction serving both storm and sanitary sewer alignments.
- 6. Crossings of storm and sanitary sewer alignments.
- 7. Sanitary sewer alignments known or suspected to have been constructed with an underdrain system;
- 8. Sanitary sewer infrastructure defects such as leaking service laterals, cracked, broken, or offset sanitary infrastructure, directly piped connections between storm drain and sanitary sewer infrastructure, or other vulnerability factors identified through Inflow/Infiltration Analyses, Sanitary Sewer Evaluation Surveys, or other infrastructure investigations.
- 9. Areas formerly served by combined sewer systems.
- 10. Any sanitary sewer and storm drain infrastructure greater than 40 years old in medium and densely developed areas.
- 11. Widespread code-required septic system upgrades required at property transfers (indicative of inadequate soils, water table separation, or other physical constraints of the area rather that poor owner maintenance).
- 12. History of multiple local health department or sanitarian actions addressing widespread septic system failures (indicative of inadequate soils, water table separation, or other physical constraints of the area rather that poor owner maintenance).

3.2 Key junction manhole dry weather screening and sampling data

You may also attach an excel spreadsheet with the same data rather than copying it to this table. If you do attach a spreadsheet, please write "See Attachment" below.

Key Junction Manhole ID	Latitude / Longitude	Screening / Sample date	Visual/ olfactory evidence of illicit discharge	Ammonia	Chlorine	Surfactants	
The identification of key junction manholes that may narrow the location of suspected illicit discharges or SSOs to an isolated pipe segment between two manholes, or key junction manholes that may be located or show evidence of illicit discharges or SSOs that may not be evident at the outfall under all circumstances, or to confirm or identify potential system vulnerability factors is underway. Once identified, these key junction manholes will be inspected during dry weather events for evidence of illicit discharges or SSOs.							

3.3 Wet weather investigation outfall sampling data

You may also attach an excel spreadsheet with the same data rather than copying it to this table. If you do attach a spreadsheet, please write "See Attachment" below.

Outfall ID	Latitude / Longitude	Sample date	Ammonia	Chlorine	Surfactants	
Following the identification of key junction manholes during dry weather inspections, follow-up wet weather sampling will be completed where inspections indicate the presence of one or more SVF, SSO, or illicit discharge.						

3.4 Data for each illicit discharge source confirmed through the catchment investigation procedure

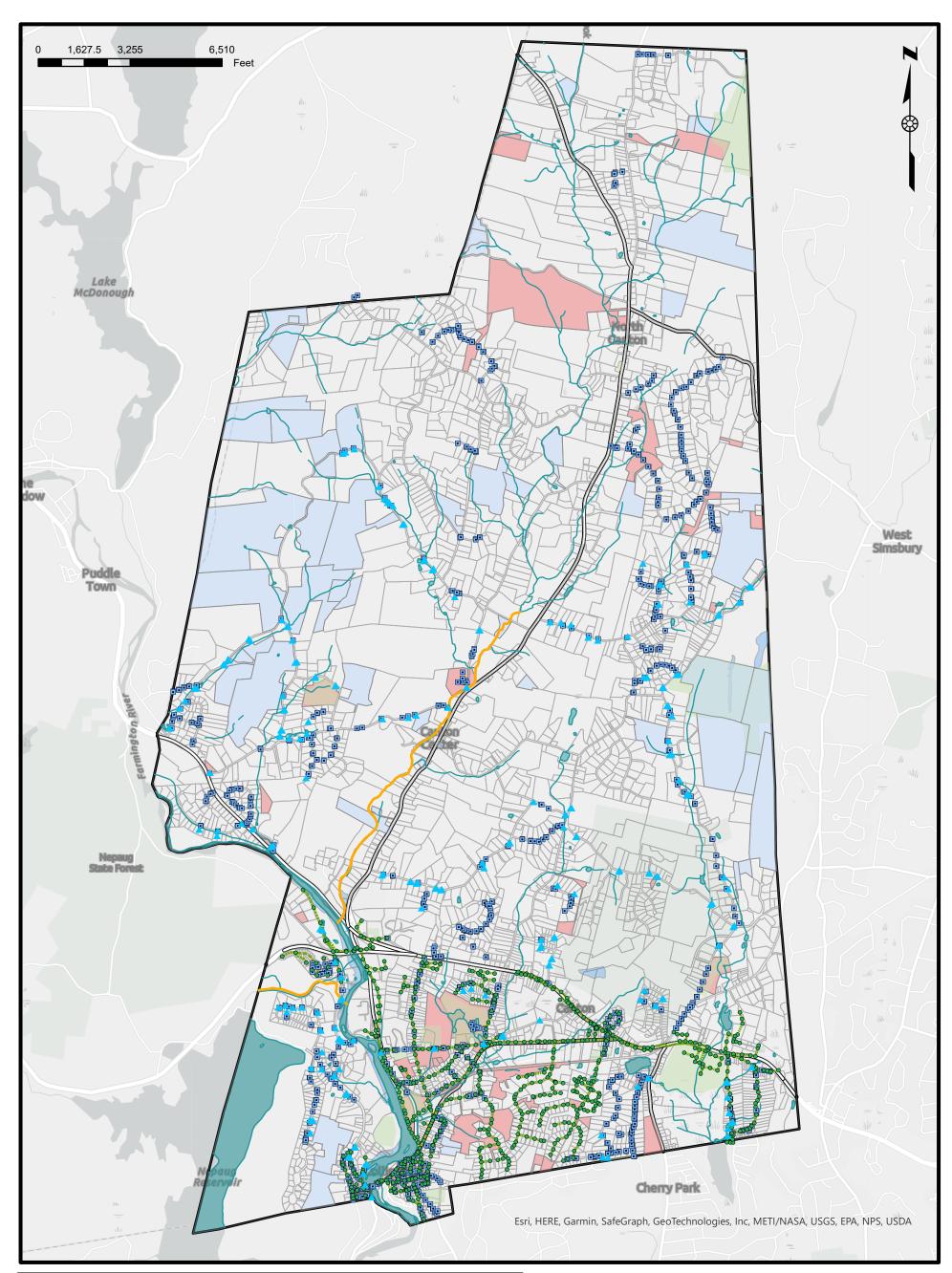
Discharge location	Source location	Discharge description	Method of discovery	Date of discovery	Date of elimination	Mitigation or enforcement action	Estimated volume of flow removed
TBD							

Part IV: Certification

"I have personally examined and am familiar with the information submitted in this document and all attachments thereto, and I certify that, based on reasonable investigation, including my inquiry of those individuals responsible for obtaining the information, the submitted information is true, accurate and complete to the best of my knowledge and belief. I understand that a false statement made in this document or its attachments may be punishable as a criminal offense, in accordance with Section 22a-6 of the Connecticut General Statutes, pursuant to Section 53a-157b of the Connecticut General Statutes, and in accordance with any other applicable statute."

Chief Elected Official or Principal Executive Officer	Document Prepared by
Print name: Robert Bessel	Print name: Kay Lehoux, Environmental Compliance Manager-Atlas
Signature / Date: Seed 7/4/2023 Email: rbessel@townofcantonct.org	Signature / Date: 4/3/2023 Email: Kay.Lehoux@oneatlas.com

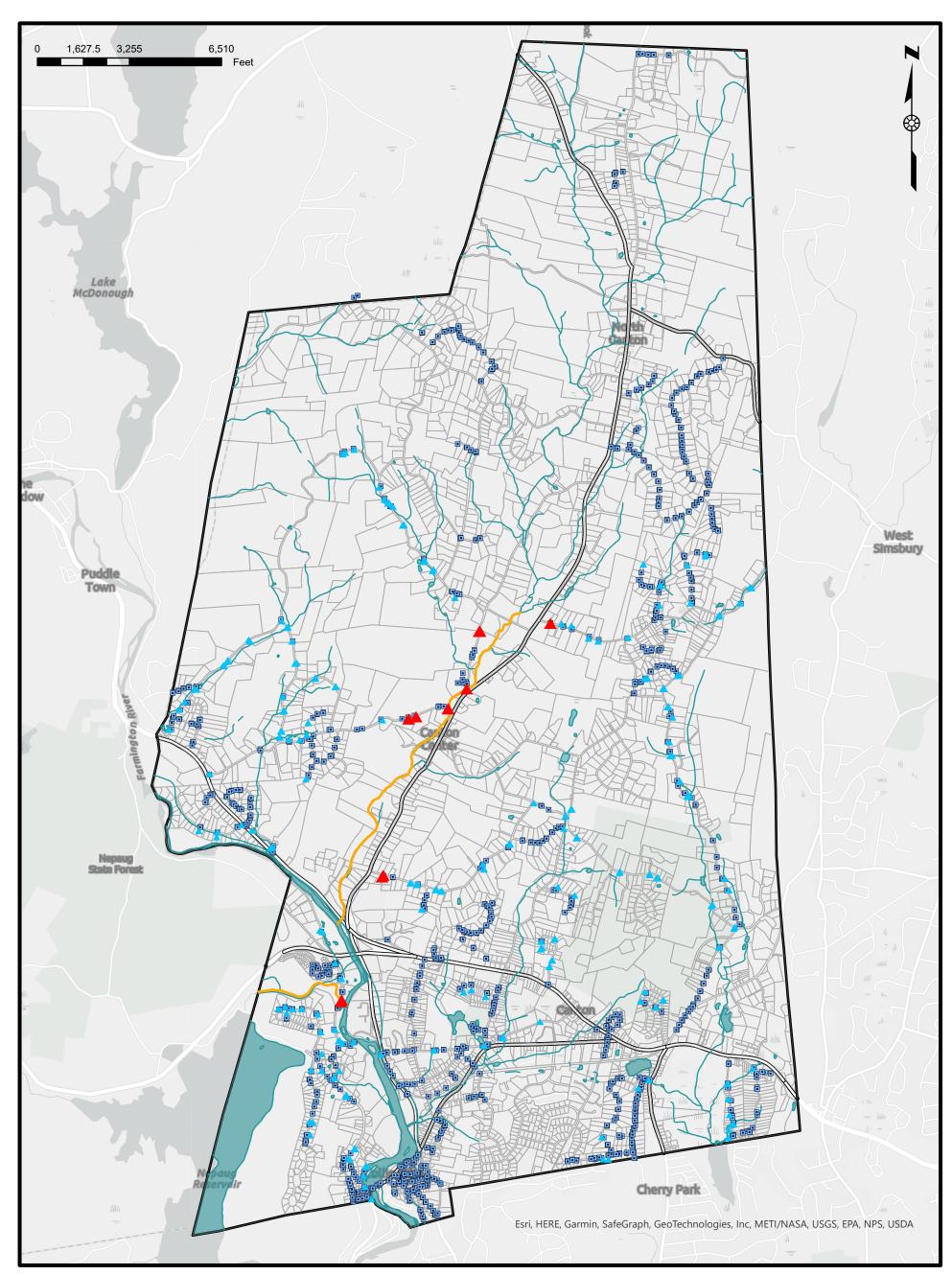
FIGURES





Town of Canton 2022 Annual Report MS4 System

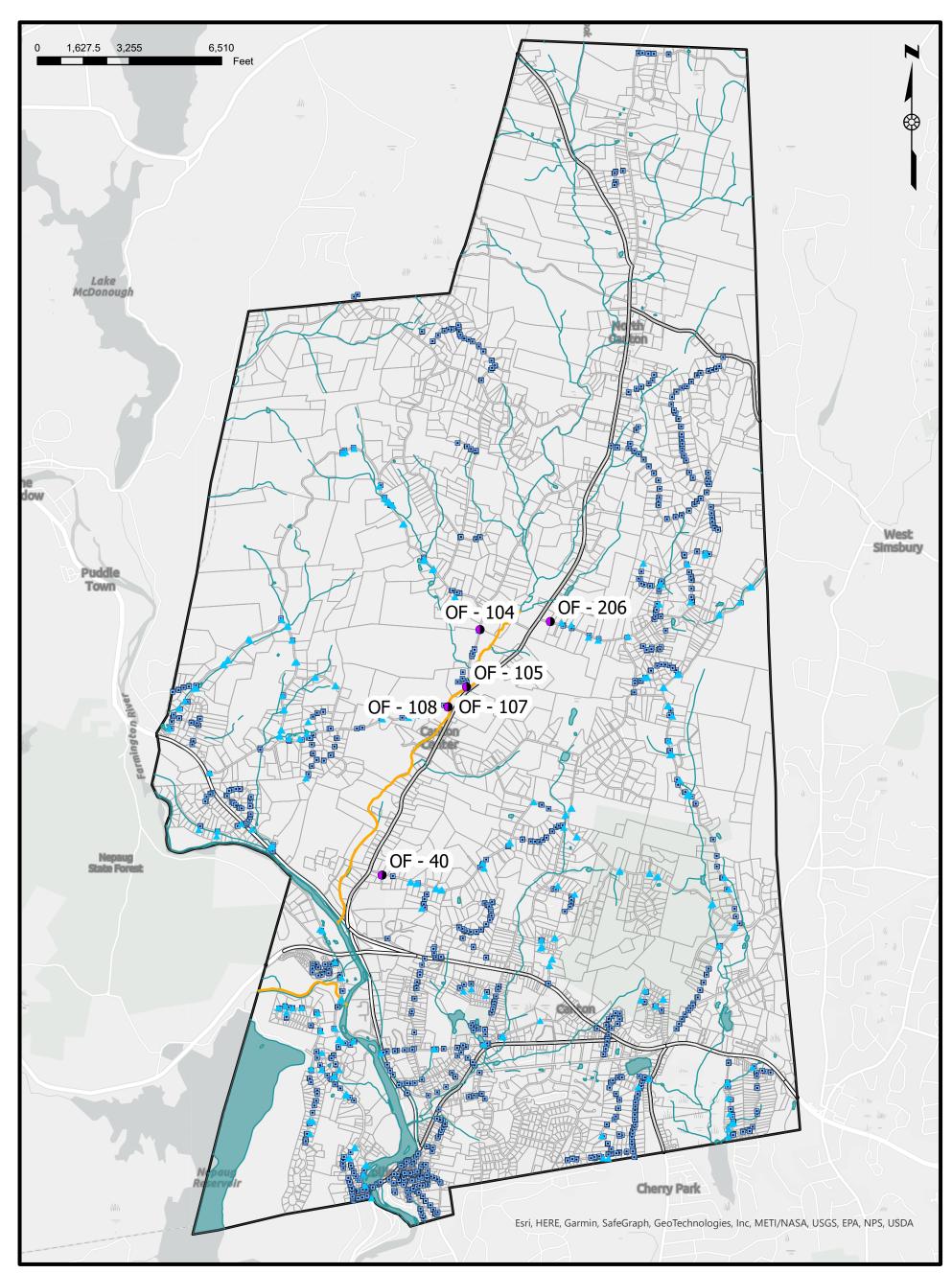


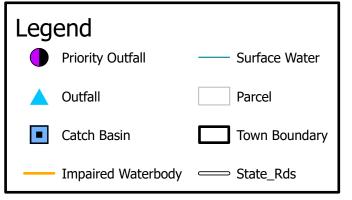


Legend						
	Outfall to Impaired Waters	—— Surface W	ater			
	Outfall	Parcel				
	Catch Basin	Town Bou	ndary			
	Impaired Waterbody	──── State_Rds				

Town of Canton 2022 Annual Report Outfalls to Impaired Waters

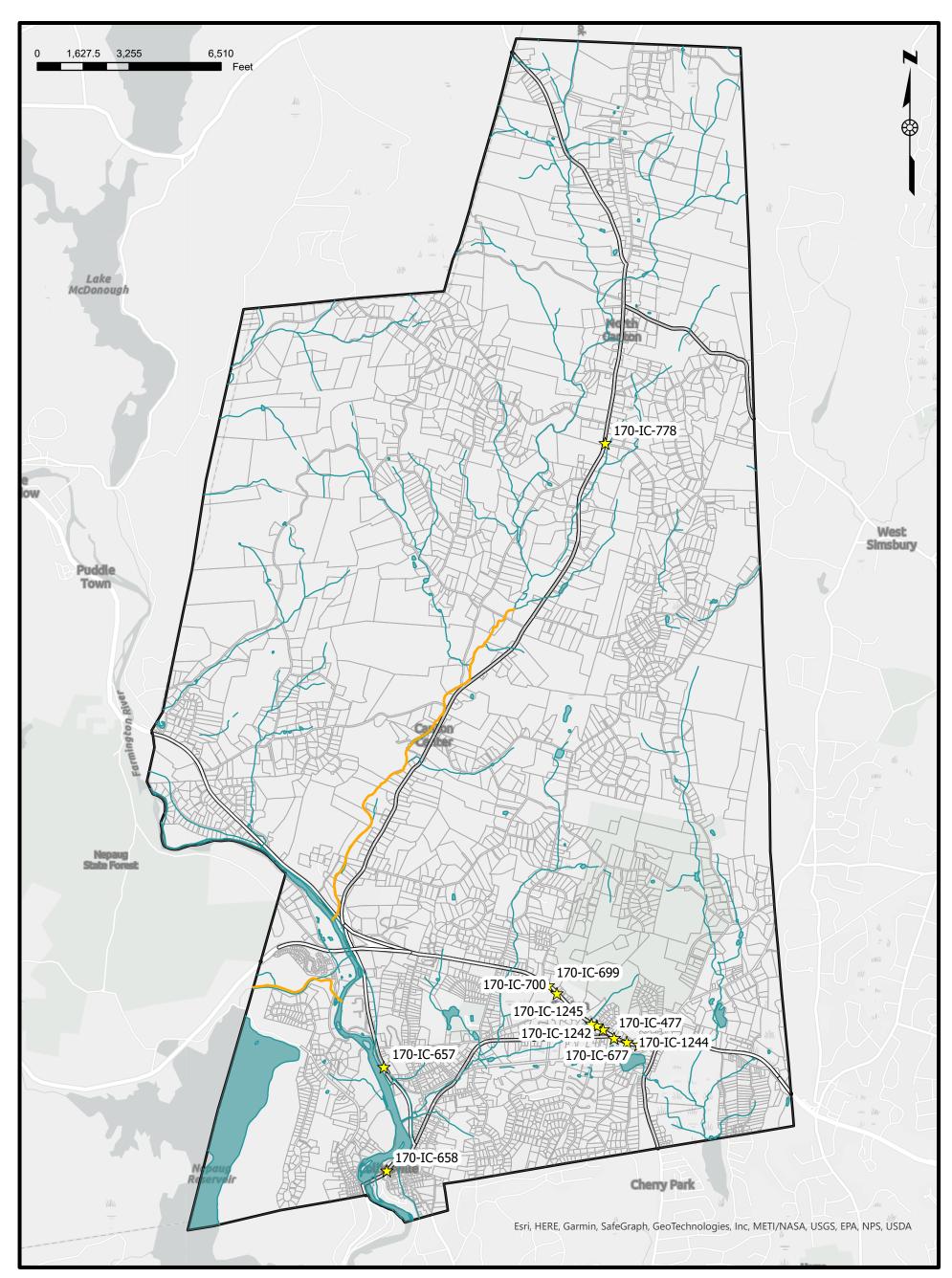






Town of Canton 2022 Annual Report Priority Outfalls

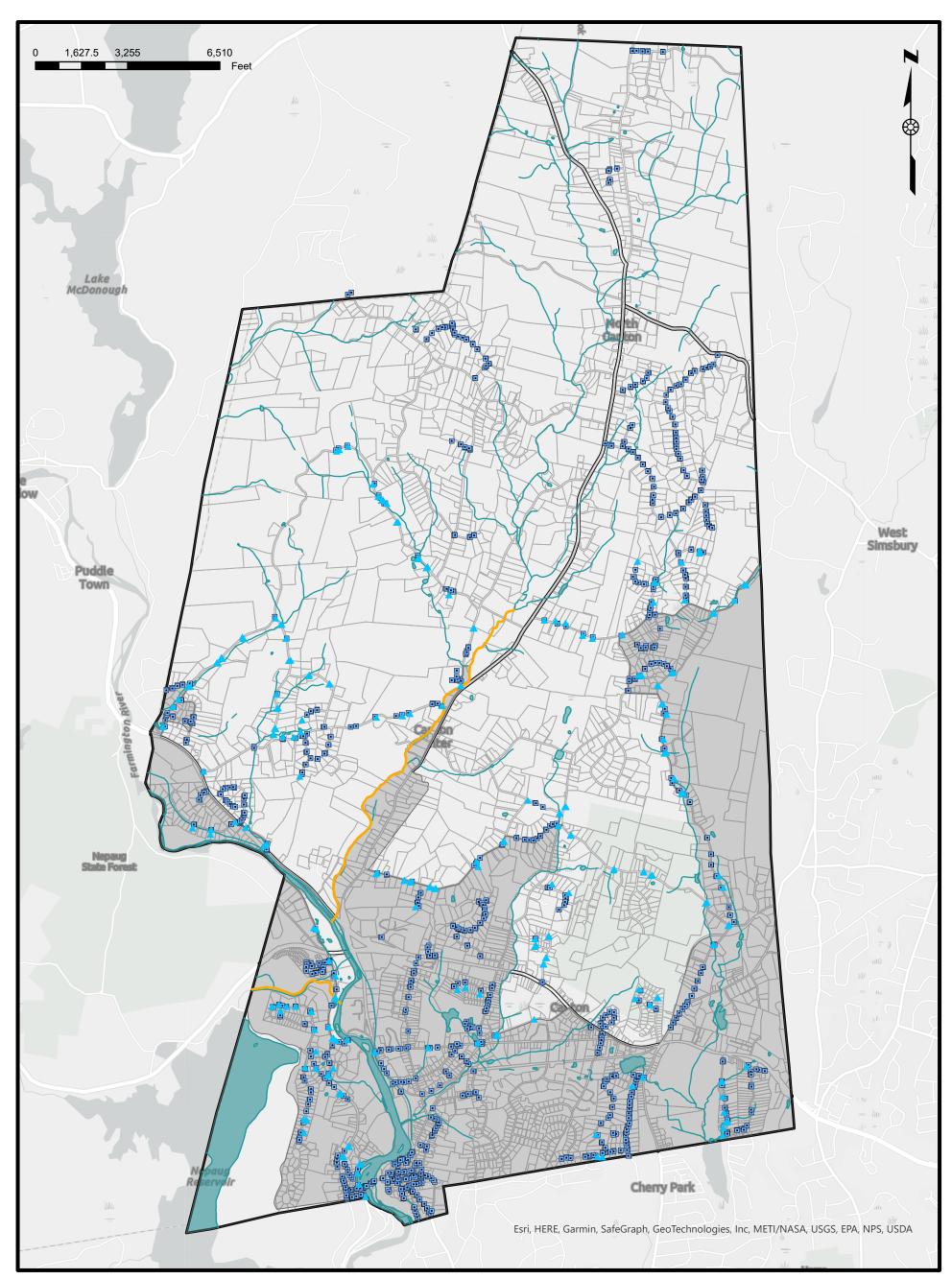


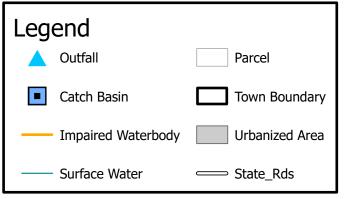


Legend ☆ CTDOT Interconnections → Impaired Waterbody Surface Water Surface Water → State_Rds → Parcel → Town Boundary

Town of Canton 2022 Annual Report CTDOT Interconnections

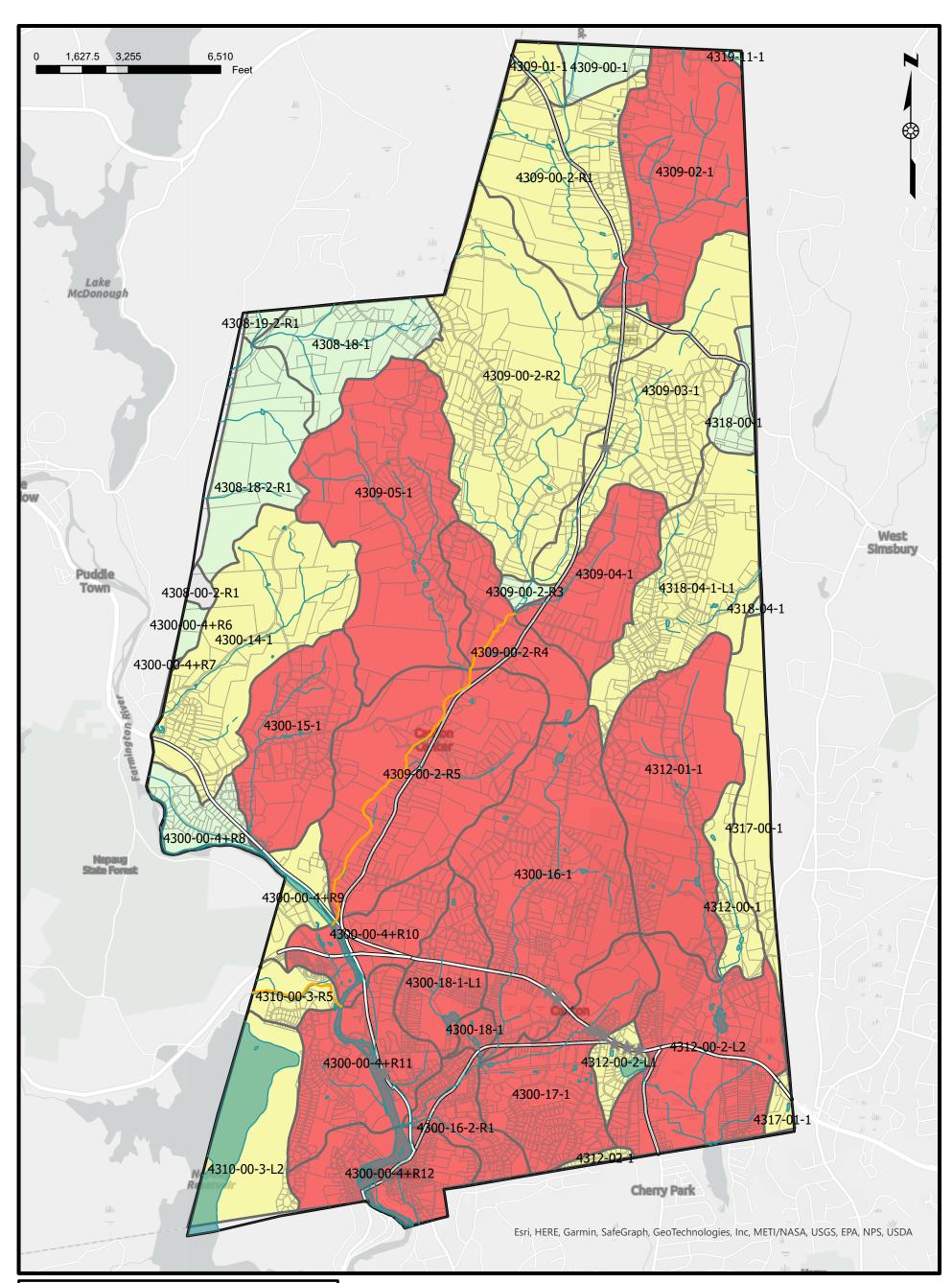


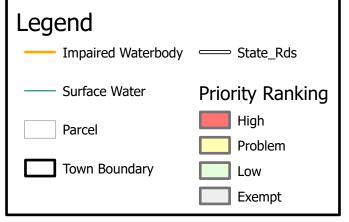




Town of Canton 2022 Annual Report Urbanized Area by Catchment

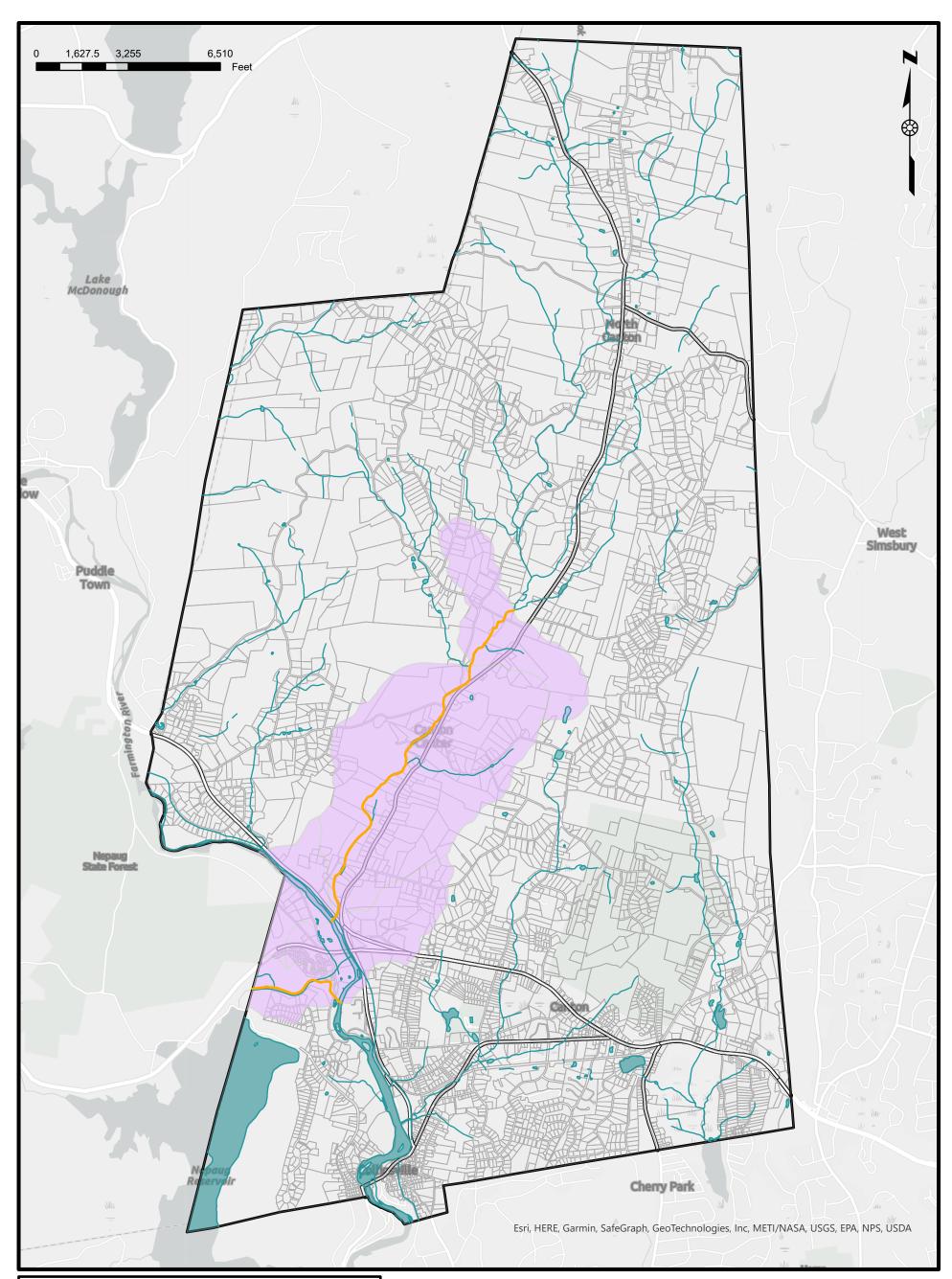






Town of Canton 2022 Annual Report Catchment Priority Ranking

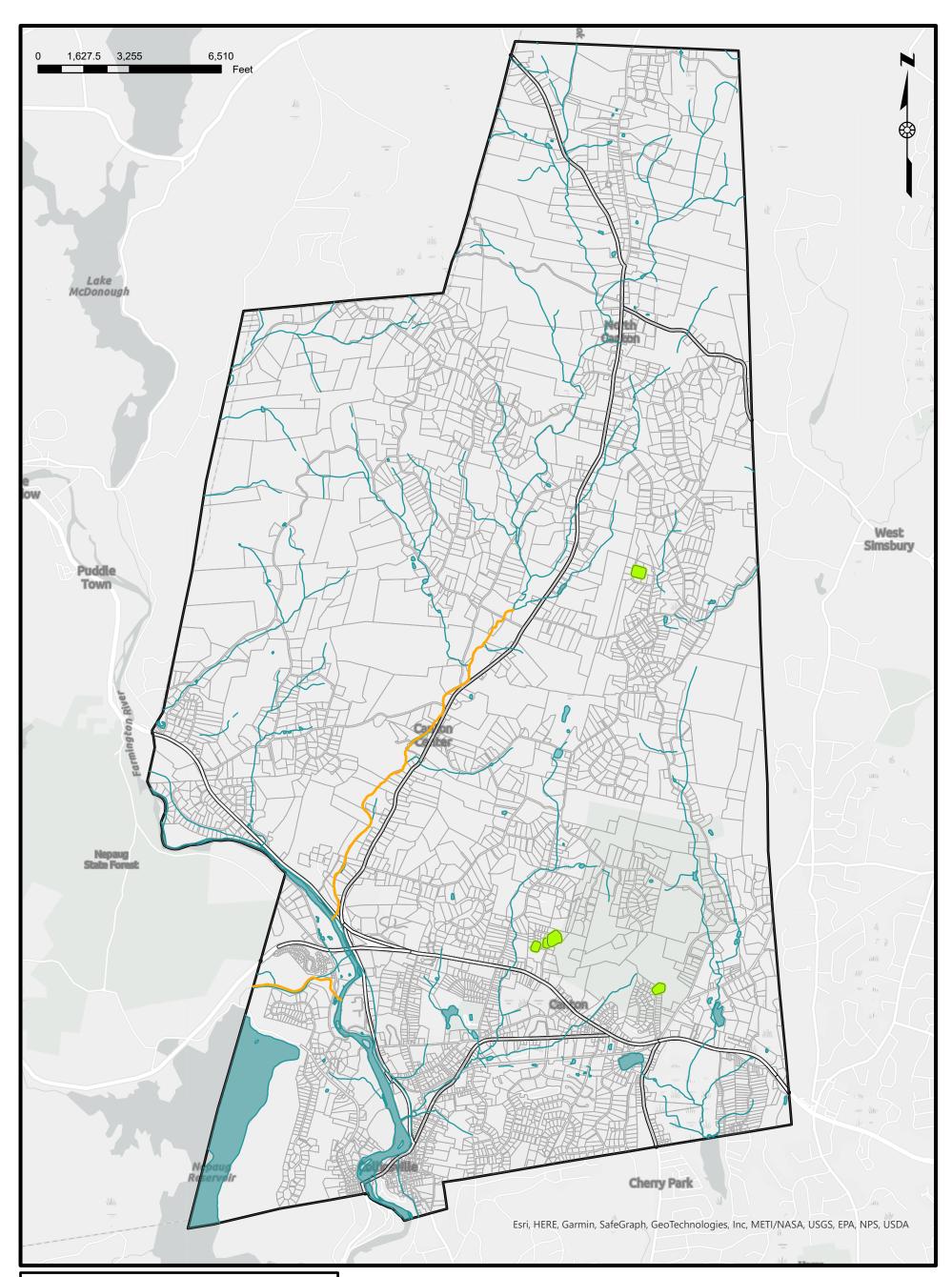


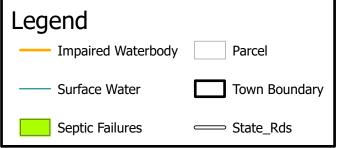


Legend	
Impaired Waterbody	Parcel
Surface Water	Town Boundary
Impaired Waters Catchment	

Town of Canton 2022 Annual Report Impaired Waters by Catchment

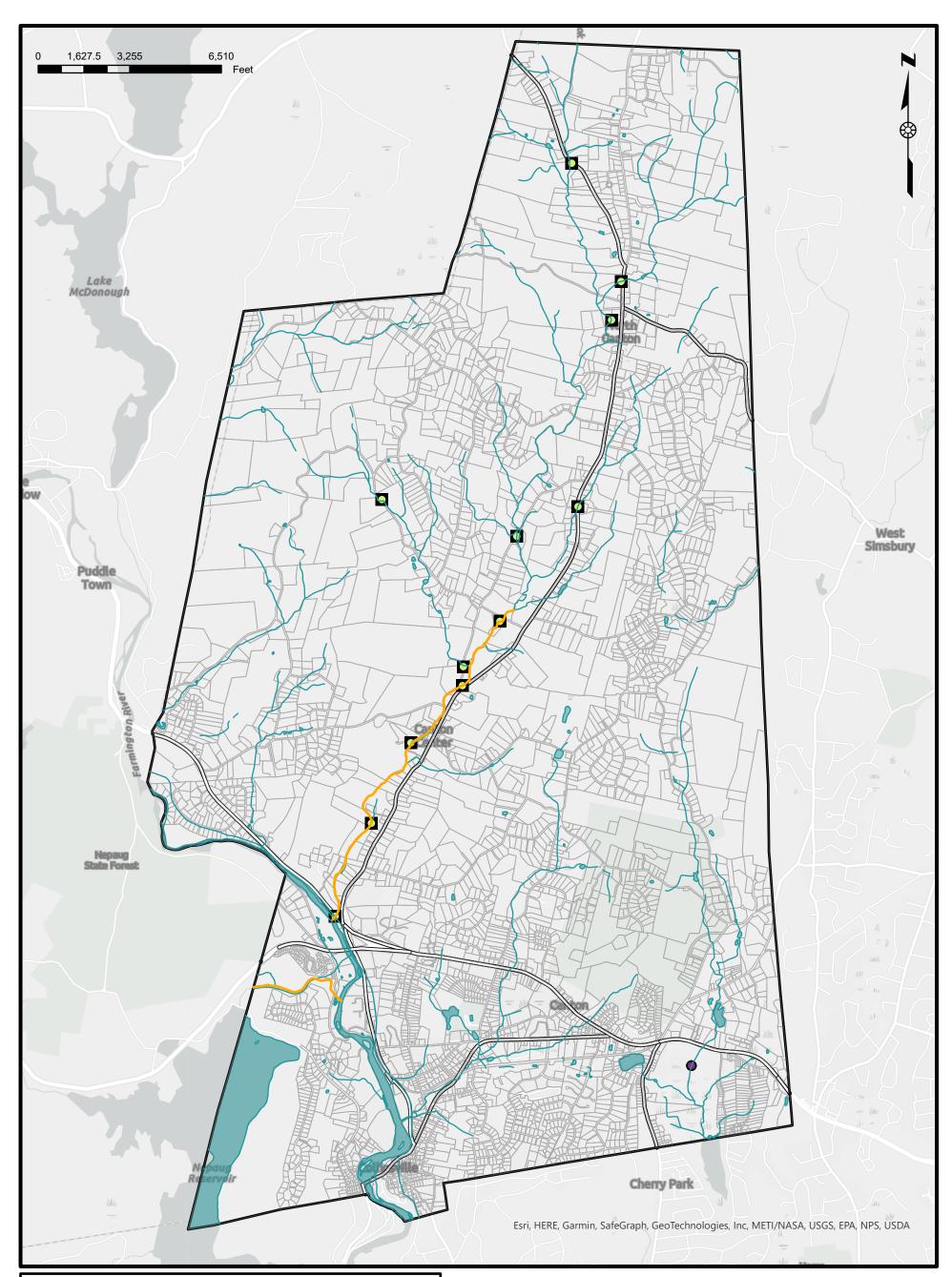


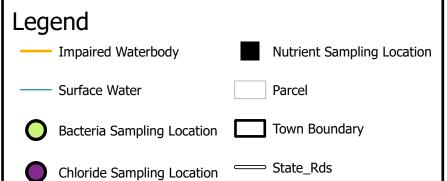




Town of Canton 2022 Annual Report 2022 Septic Failures

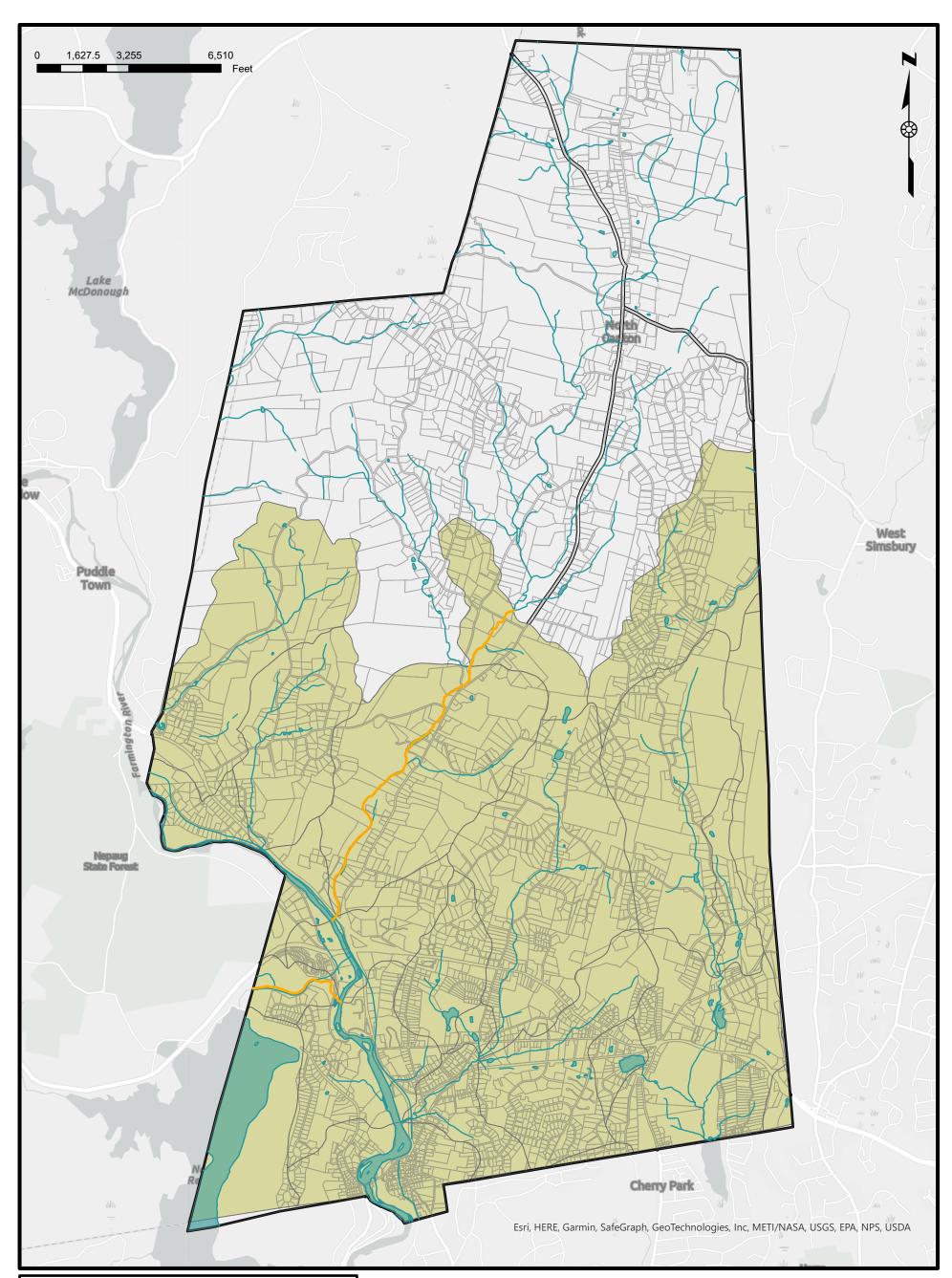


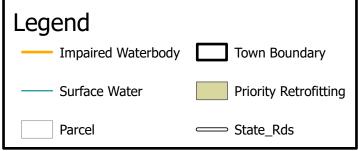




Town of Canton 2022 Annual Report FRWA Sampling







Town of Canton 2022 Annual Report Prioritized Retrofitting by Catchment



ATTACHMENT I

Town of Canton 2022 Wet Weather Sampling

						Gener	al Parame	ters			Bac	terial
Outfall ID	Inspection Date	Condition	Discharge Description	Temperature (°C) ⁽³⁾	рН (SU) ⁽³⁾	Dissolved Oxygen (mg/L)	SPC (uS/cm)	ORP (mV)	Turbidity (NTU)	Odor	Escherichia Coli MPN/	Total Coliforms /100mL
OF-206	8/26/2022	Poor	Outfall half-filled with sediment. Sample is clear with little suspended sediment .	23.7	5.97	4.79	3.2	99	34.10	No	>24,200	>24,200
OF-104	8/26/2022	Excellent	Discharge mostly clear with little suspended seditment. Light brown color.	24.5	6.06	4.92	27.8	156.4	39.73	No	15,500	>24,200
OF-105	8/26/2022	Excellent	Clear with suspended sediment. Light brown color.	25.7	6.05	6.68	93	176.2	48.47	No	3,450	>24,200
OF-107	9/22/2022	Fair	Approximately 1-inch of sediment within outfall. Very low flow. Discharge appearance is clear.	18.9	7.31	5.61	62.4	162.5	13.20	No	10,500	>24,200
OF-108	9/22/2022	Fair	Approximately 2-inches of sediment in outfall. Very low flow discharged from outfall. Appearance of discharge is clear, no color.	17.3	6.41	6.42	21.2	175.8	14.03	No	7,270	>24,200
OF-40	8/26/2022	Good	Heavy foam. Clear. Organic- like odor.	22.9	6.11	5.08	221.2	77.3	18.35	Yes	5,170	>24,200

Notes:
* All highlighted bacterial concentrations are required for follow-up investigations.
*Highlighting is based on the following criteria;
1. E. Coli >235/100mL for Swimming Areas, and >410 col/100mL for all others.
2. Total Coliform > 500 col/100mL
3. Fecal Coliform >31 col/100 mL for Class SA and >260 col/100mL for Class SB
4. Enterococci >104 col/100mL for Swimming Areas and >500 col/100mL for all others.



Atlas Technical Consultants, LLC 290 Roberts Street, Suite 301 East Hartford, CT 06108



Date:

2022

Client Name: *Town of Canton*

Outfall ID OF-104





Atlas Technical Consultants, LLC 290 Roberts Street, Suite 301 East Hartford, CT 06108

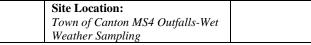


Date:

2022

Client Name: *Town of Canton*

Outfall ID OF-105







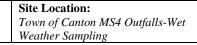
Atlas Technical Consultants, LLC 290 Roberts Street, Suite 301 East Hartford, CT 06108



Date:

2022

Client Name: *Town of Canton*



Outfall ID OF-206	

Atlas Technical Consultants, LLC 290 Roberts Street, Suite 301 East Hartford, CT 06108




Date:

2022

Client Name: *Town of Canton*





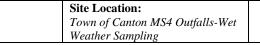
Atlas Technical Consultants, LLC 290 Roberts Street, Suite 301 East Hartford, CT 06108



Date:

2022

Client Name: *Town of Canton*



Outfall ID OF-107	

Atlas Technical Consultants, LLC 290 Roberts Street, Suite 301 East Hartford, CT 06108



Date:

2022

Client Na Town of C

omo.	Site Location:	
ame: Canton	Town of Canton MS4 Outfalls-Wet Weather Sampling	

Outfall ID	
ID OF-108	



Analysis _{Septer}	Report nber 23, 2022			-	ATC Asso 290 Robe		s ., Suite 301			
Sample Inform	nation		<u>Custod</u>	y Informat	ion		Date	<u>e</u>	<u>Time</u>	
Matrix:	STORM WA	TER	Collecte	d by:			09/22	2/22	12:40	
Location Code:	ATC-EHDAS	5	Receive	d by:	СР		09/22	2/22	17:10	
Rush Request:	48 Hour		Analyze	d by:	see "By"	below				
P.O.#:			Labora	atory [<u>Data</u>		_	-): GCM39455): CM39455	
Project ID:	TOWN OF CA	NTON MS4	SW COMP	LIANCE						
Client ID:	OF-107									
Parameter		Result	RL/ PQL	Units	Dilu	ition D	ate/Time	Ву	Reference	
Escherichia Coli		10500	10	MPN/100	mls 1	0 09	9/22/22 19:35	M/LJ	SM9223B-16	
Total Coliforms		>24200	10	MPN/100	mls 1	0 09	9/22/22 19:35	M/LJ	SW9223B-16	

RL/PQL=Reporting/Practical Quantitation Level ND=Not Detected BRL=Below Reporting Level

Comments:

Phyllis, Shiller, Laboratory Director September 23, 2022 Official Report Release To Follow



Analysis _{Septer}	Report aber 23, 2022		F	FOR:	ATC 290	Luke White Associates Roberts St., S Hartford, CT	Suite 301		
Sample Inform	nation		Custody	Informa	ation		Dat	<u>e</u>	Time
Matrix:	STORM WATER	र	Collected	by:			09/2	2/22	12:50
Location Code:	ATC-EHDAS		Received	by:	СР		09/2	2/22	17:10
Rush Request:	48 Hour		Analyzed I	by:	see	"By" below			
P.O.#:		<u> </u>	_aborat	tory	Dat	ta	-	-	D: GCM39455 D: CM39456
Project ID:	TOWN OF CANTC	N MS4 S	W COMPLI	ANCE					
Client ID:	OF-108								
Parameter	Re		RL/ PQL	Unit	s	Dilution	Date/Time	Ву	Reference
Escherichia Coli	-	270	10	MPN/10	• • • • • •	10	09/22/22 19:35	M/LJ	SM9223B-16
Total Coliforms	>2	4200	10	MPN/10	0 mls	10	09/22/22 19:35	M/LJ	SW9223B-16


RL/PQL=Reporting/Practical Quantitation Level ND=Not Detected BRL=Below Reporting Level

Comments:

Phyllis Shiller, Laboratory Director September 23, 2022 **Official Report Release To Follow**

Friday, Septe	ember 23, 2022		Sample Criteria Exc	eedances Report				Page 1 of 1
	CT: GBM, GWP	, RC, SWP	GCM39455 - A	•				
State:	СТ						RL	Analysis
SampNo	Acode	Phoenix Analyte	Criteria	Result	RL	Criteria	Criteria	Units
*** No Data t	o Display ***							

Phoenix Laboratories does not assume responsibility for the data contained in this exceedance report. It is provided as an additional tool to identify requested criteria exceedences. All efforts are made to ensure the accuracy of the data (obtained from appropriate agencies). A lack of exceedence information does not necessarily suggest conformance to the criteria. It is ultimately the site professional's responsibility to determine appropriate compliance.





Analysis August	Report 29, 2022			FOR:	ATC 290	ELuke Whitel Associates Roberts St., Hartford, CT	t., Suite 301			
Sample Inform	nation		Custo	dy Inform	nation		Da	te	Time	
Matrix:	STORM WA	ATER	Collec	ted by:			08/2	26/22	16:00	
Location Code:	ATC-EHDA	S	Recei	ved by:	В		08/2	26/22	17:30	
Rush Request:	48 Hour		Analyz	zed by:	see	"By" below				
P.O.#:			<u>Labo</u>	ratory	Dat	ta		_	D: GCM16552 D: CM16552	
Project ID:	TOWN OF CA	NTON MS4	SW COM	IPLIANCE						
Client ID:	OF-104									
Parameter		Result	RL/ PQL	Ur	nits	Dilution	Date/Time	By	Reference	
Escherichia Coli		15500	10	MPN/1	00 mls	10	08/26/22 18:40	LJ/KDB	SM9223B-16	
Total Coliforms		>24200	10	MPN/1	00 mls	10	08/26/22 18:40	LJ/KDB	SW9223B-16	

RL/PQL=Reporting/Practical Quantitation Level ND=Not Detected BRL=Below Reporting Level

Comments:

Phyllis Shiller, Laboratory Director August 29, 2022 Official Report Release To Follow



Analysis August	Report 29, 2022			FOR:	ATC A 290 Rc	uke Whiteh ssociates oberts St., S lartford, CT	t., Suite 301			
Sample Inforn	nation		<u>Custod</u>	<u>y Informa</u>	<u>tion</u>		Da	te	Time	
Matrix:	STORM WA	TER	Collecte	d by:			08/2	26/22	16:10	
Location Code:	ATC-EHDAS	6	Receive	d by:	В		08/2	26/22	17:30	
Rush Request:	48 Hour		Analyze	d by:	see "E	By" below				
P.O.#:			Labora	atory I	Data	<u>a</u>			D: GCM16552 D: CM16553	
Project ID:	TOWN OF CAN	NTON MS4	SW COMP	LIANCE						
Client ID:	OF-206									
Parameter		Result	RL/ PQL	Unit	s C	Dilution	Date/Time	Ву	Reference	
Escherichia Coli		>24200	10	MPN/100) mls	10	08/26/22 18:40	LJ/KDB	SM9223B-16	
Total Coliforms		>24200	10	MPN/100) mls	10	08/26/22 18:40	LJ/KDB	SW9223B-16	

RL/PQL=Reporting/Practical Quantitation Level ND=Not Detected BRL=Below Reporting Level

Comments:

Phyllis Shiller, Laboratory Director August 29, 2022 Official Report Release To Follow



Analysis August	Report 29, 2022			FOR:	ATC 290	: Luke Whitel Associates Roberts St., t Hartford, CT	es St., Suite 301				
Sample Inforn	nation		<u>Custoc</u>	ly Inform	ation		Da	ate	Time		
Matrix:	STORM WA	ATER	Collecte	ed by:			08/	26/22	16:30		
Location Code:	ATC-EHDA	S	Receive	ed by:	В		08/	26/22	17:30		
Rush Request:	48 Hour		Analyze	ed by:	see	"By" below					
P.O.#:			<u>Labor</u>	atory	Dat	<u>ta</u>			D: GCM16552 D: CM16554		
Project ID:	TOWN OF CA	NTON MS4	SW COMF	LIANCE							
Client ID:	OF-40										
Parameter		Result	RL/ PQL	Uni	its	Dilution	Date/Time	e By	Reference		
Escherichia Coli		5170	10	MPN/10	00 mls	10	08/26/22 18:4) LJ/KDB	SM9223B-16		
Total Coliforms		>24200	10	MPN/10	00 mls	10	08/26/22 18:4) LJ/KDB	SW9223B-16		

RL/PQL=Reporting/Practical Quantitation Level ND=Not Detected BRL=Below Reporting Level

Comments:

Phyllis Shiller, Laboratory Director August 29, 2022 Official Report Release To Follow



Analysis August	Report 29, 2022			FOR:	ATC 290	: Luke Whitel 3 Associates Roberts St., t Hartford, CT	es t., Suite 301				
Sample Inform	nation		<u>Custody</u>	/ Informa	ation		D	ate	Time		
Matrix:	STORM WA	ATER	Collected	d by:			08	/26/22	15:45		
Location Code:	ATC-EHDA	S	Received	d by:	В		08	/26/22	17:30		
Rush Request:	48 Hour		Analyzed	l by:	see	"By" below					
P.O.#:			Labora	atory	Dat	<u>ta</u>	Ph		D: GCM16552 D: CM16555		
Project ID:	TOWN OF CA	NTON MS4	SW COMPL	IANCE							
Client ID:	OF-105										
Parameter		Result	RL/ PQL	Uni	ts	Dilution	Date/Tim	e By	Reference		
Escherichia Coli		3450	10	MPN/10	0 mls	10	08/26/22 18:4	0 LJ/KDB	SM9223B-16		
Total Coliforms		>24200	10	MPN/10	0 mls	10	08/26/22 18:4	0 LJ/KDB	SW9223B-16		

RL/PQL=Reporting/Practical Quantitation Level ND=Not Detected BRL=Below Reporting Level

Comments:

Phyllis Shiller, Laboratory Director August 29, 2022 Official Report Release To Follow

Monday, Au	gust 29, 2022		Sample Criteria Ex	nple Criteria Exceedances Report							
Criteria:	CT: GAM, GWF	P, RC, SWP	GCM16552 -	•							
State:	СТ						RL	Analysis			
SampNo	Acode	Phoenix Analyte	Criteria	Result	RL	Criteria	Criteria	Units			
*** No Data	to Display ***										

Phoenix Laboratories does not assume responsibility for the data contained in this exceedance report. It is provided as an additional tool to identify requested criteria exceedences. All efforts are made to ensure the accuracy of the data (obtained from appropriate agencies). A lack of exceedence information does not necessarily suggest conformance to the criteria. It is ultimately the site professional's responsibility to determine appropriate compliance.

CHAIN OF CUSTODY RECORD Eventions Eventions Eventions Eventions Marchester. (7 0604) Fax. Real finance Proves rtc. Email: info@phoenklabs.com Fax. (860) 645-6733 XEmail: info@phoenklabs.com Xemailine Xemail:	Temponant: IPK ICE I No. I Temponant Ps of Data Delivery/Contact Options:	luke.whitehouse@oneatlas.com	Project P.O: This section MUST be completed with Bottle Quantities.		1 1 1 2 2 2 2 2 2 2 2 2 2 2 2 2 2 2 2 2		7 7	2	7		<u></u> [][Data Package Trer II Checklist Full Data Package* SMART Phoenix Std Report	
CHAIN OF CUSTODY F CHAIN OF CUSTODY F S87 East Middle Tumpike, P.O. Box 370, M Famalit: info@phoenixlabs.com Fast Middle Tumpike, P.O. Box 370, M Email: info@phoenixlabs.com Fast Middle Tumpike, P.O. Box 370, M Client Services (860) 64 Client Services (860) 64 Client Services (860) 64 ILC Project: Town of the time involution of time involution of the time involution of tinvolutinvolutinvolution of time involution of time involutinvoluti	Fax	X Email:			10710 100710 1007							RCP Cert GW Protection SW Protection	<u>ں اوں ا</u> يو	
B87 587 nc. nc. nc. bate ample Date: Sample Date:	AIN OF CUSTODY RECORD dle Tumpike, P.O. Box 370, Manchester, C1	60		Analysis Request	NS.			- 11-	╉┼──┼					
		Email: i	Atlas Technical Consultants, LLC 290 Roberts Street East Hartford, CT 06108	Waste of the second	Date Sampled	8 22 1	5/22				Accepted by:		Comments, Special Requirements or Regulations: CT DAS Rates	

ATTACHMENT II

Town of Canton 2022 Dry Weather Inspections

Outfall ID	Inspection Date	Material	Subtype	Diameter (Inches)	Condition	Erosion Control	Notes	Maintenance Or Erosion Control Needed?	lillicit Discharge?	Illicit Discharge Flow Type	Illicit Discharge Description	Longitude	Latitude
OF-5	6/20/2022	Concrete	Endwall	18	Good	Good	Culverted stream. Three (3) 18-inch metal corrugated pipes.	No	No			-72.87955543	41.8204329
OF-6	6/20/2022	Corrugated Steel	Endwall	18	Good	Fair	Corrugated steel, concrete endwall.	No	No			-72.87970815	41.82039942
OF-9	6/20/2022	Concrete	Endwall	18	Fair	Fair	Concrete block head wall.	No	No			-72.87881881	41.81655661
OF-9	6/20/2022	Concrete	Endwall	18	Fair	Fair	Concrete block head wall.	No	No			-72.87880646	41.81440136
OF-26	6/20/2022	Concrete	Endwall	36	Good	Fair	Iron stain on discharge, clear flow no odor	No	Yes	Steady	Clear flow, iron staining	-72.88987708	41.8208011
OF-27	6/20/2022	Concrete	Flared End	24	Poor	Poor	Sediment 8-10 inches at end. Heavy over growth, no erosion control.	Maintenance and Erosion Control	No			-72.89124251	41.81999105
OF-29	6/20/2022	Concrete	Flared End	18	Good	Good	Concrete flare end,18- inch diameter. Some riprap.	No	No			-72.89507832	41.81307512
OF-28	6/20/2022	Concrete	Flared End	18	Poor	Poor	Concrete flared end, 18- inch diameter. Depressed area set in soil. Standing water in pipe and depression.	Maintenance and Erosion Control	No			-72.89574307	41.81309521
OF-30	6/20/2022	Concrete	Flared End	18	Fair	Poor	Concrete flared end, 18- inches. Next to drainage pipe is a 24-inch flare to 18- inch pipe concrete flared end. Discharges into wetland-standing water.	Maintenance and Erosion Control	No			-72.8959407	41.81526447
OF-14	6/20/2022	Concrete	Other	18	Fair	Fair	Concrete pipe, stone/boulder erosion control, dry , 6- inches of sediment inside pipe.	Maintenance and Erosion Control	No			-72.88790976	41.82851945
OF-60	6/20/2022						No outfall or culvert found					-72.88804451	41.82851945
OF-24	6/20/2022	Concrete	Endwall	18	Fair	Fair	Concrete pipe parallel to endwall of OF-23.	Maintenance and Erosion Control	No			-72.90237264	41.83238832
OF-24	6/20/2022	Concrete	Endwall	18	Good	Fair	 18 -inch concrete pipe. Dry,no sediment, discharge adjacent to OF- 23 . Drainage swale, covered stone box drain. 	Erosion Control	No			-72.90237264	41.83238832
OF-50	6/20/2022	Concrete	Endwall	18	Good	Poor	Stone Endwall with concrete pipe 18 -inch.	Erosion Control	No			-72.90280383	41.83176583



Town of Canton 2022 Dry Weather Inspections

Outfall ID	Inspection Date	Material	Subtype	Diameter (Inches)	Condition	Erosion Control	Notes	Maintenance Or Erosion Control Needed?	lillicit Discharge?	Illicit Discharge Flow Type	Illicit Discharge Description	Longitude	Latitude
OF-25	6/20/2022	HDPE	Other	18	Good	Excellent	Discharge to catch basin. Receives from catch basin upflow, that receives discharge from 4- inch corrugated pipe.	No	No			-72.90272298	41.83175914
OF-19	6/20/2022	Concrete	Endwall	18	Good	Fair	Stone endwall with 18- inch concrete pipe set back in endwall. Natural rounded boulders channel cut by erosion.	Erosion Control	No			-72.9021301	41.83443645
OF-18	6/20/2022	Concrete	Endwall	18	Good	Fair	 18- inch concrete pipe, dry, no sediment, discharge adjacent to OF- 23 . Drainage swale, covered stone box drain. Discharges to outfall OF- 19. 	Erosion Control	No			-72.90204925	41.83450338
OF-20	6/20/2022	Concrete	Other	18	Fair	Poor	18 -inch concrete pipe, sediment channel cut by erosion.	Maintenance and Erosion Control	No			-72.90388995	41.83415151
OF-20	6/20/2022	Concrete	Other	18	Fair	Poor	 18 -inch concrete pipe, 1/2 filled with sediment, and sediment channel cut by erosion. 	Maintenance and Erosion Control	No	-		-72.90387283	41.83421557
OF-22	6/20/2022	Concrete	Endwall	24	Good	Good	24- inch. Stormwater flow received from catch basin on road.	No	No			-72.90392673	41.83347932
OF-21	6/20/2022	Concrete	Other	18	Fair	Poor	Surface discharge to 18- inch culvert stream clear flow discharge to OF-23.	Maintenance and Erosion Control	No			-72.90373808	41.83362657
OF-160	6/20/2022	Unknown	Unknown	Unknown	Poor	Poor	Covered pipe not visible, surface water would flow in sediment channel along road.	Maintenance and Erosion Control	No			-72.87884576	41.83551403
OF-162							Bridge over top of stream. No culvert or outfall.		No			-72.88156766	41.83778961
OF-161							Bridge over top of stream. No culvert or outfall.		No			-72.88177427	41.83769592
OF-159	6/20/2022	Corrugated Steel	Endwall	18	Fair	Poor	18- inch corrugated steel pipe with mortared stone end wall, dry, receives surface runoff from road.	Maintenance and Erosion Control	No			-72.87869305	41.83566128



Outfall ID	Inspection Date	Material	Subtype	Diameter (Inches)	Condition	Erosion Control	Notes	Maintenance Or Erosion Control Needed?	lillicit Discharge?	Illicit Discharge Flow Type	Illicit Discharge Description	Longitude	Latitude
OF-166	6/20/2022	Concrete	Endwall	18	Poor	Poor	18 -inch corrugated steel pipe with mortared stone end wall, dry, receives surface runoff from road. Filled with sediment dry.	Maintenance and Erosion Control	No			-72.88883503	41.84037297
OF-165	6/20/2022	Concrete	Endwall	18	Fair	Poor	Culvert, Stone Endwall with 18- inch concrete pipe, half filled with sediment.	Maintenance and Erosion Control	No			-72.8886913	41.84045998
OF-163	6/20/2022	Precast	Endwall	24	Poor	Fair	18 -inch corrugated steel pipe with mortared stone end wall dry, receives surface runoff from road, crosses road to location OF-164.	Maintenance and Erosion Control	No		-	-72.88978724	41.84078791
OF-164	6/20/2022	Stone	Endwall	24	Poor	Poor	From stone endwall filled in with soil. aA clay pip extends approximately 5 feet out from end wall into standing water.	Maintenance and Erosion Control	No			-72.88977826	41.84070091
OF-169	6/20/2022	Concrete	Endwall	18	Good	Good	18- inch corrugated steel pipe with mortared stone end wall, dry, receives surface runoff from road.	No	No			-72.89369492	41.84090168
OF-167	6/20/2022	Concrete	Endwall	18	Poor	Fair	Stone headwall with concrete pipe half filled with soil. Channel contains wood chips.	Maintenance and Erosion Control	No			-72.89364102	41.84103553
OF-169	6/20/2022	Precast	Endwall	18	Fair	Fair	18- inch corrugated steel pipe with mortared stone end wall, dry, receives surface runoff from road. Filled with sediment. Entering pipe headwall crosses road to OF-70.	Maintenance and Erosion Control	No			-72.89923752	41.84432812



Outfall ID	Inspection Date	Material	Subtype	Diameter (Inches)	Condition	Erosion Control	Notes	Maintenance Or Erosion Control Needed?	lillicit Discharge?	Illicit Discharge Flow Type	Illicit Discharge Description	Longitude	Latitude
OF-170	6/20/2022	Concrete	Endwall	18	Good	Fair	Stone Endwall with 18 - inch concrete pipe, some natural rounded boulders below pipe discharge, standing water puddle and sediment eroded channel. Heavily overgrown around endwall.	Erosion Control	No			-72.8993004	41.84425451
OF-56	6/20/2022	Corrugated Steel	Other	48	Good	Good	Entrance of stream flowing through culvert. Corrugated steel, 48 - inches, some riprap.	No	No			-72.90069279	41.84646286
OF-33	6/20/2022	Precast	Flared End	30	Excellent	Good	30- inch precast with flared end.	No	No			-72.90092635	41.8451847
OF-38	6/20/2022	Corrugated Steel	Other	24	Good	Good	Exit of stream flowing through 24- inch corrugated steel. Culvert, some riprap.	No	No			-72.90071974	41.84637587
OF-172	6/20/2022	HDPE	Other	24	Good	Good	Corrugated HDPE pipe entrance to surface water flowing under road. Downward sloping stream with riprap leading into pipe.	No	No			-72.89986634	41.84704505
OF-171	6/20/2022	HDPE	Flared End	24	Excellent	Good	24 hdpe receives water from catch basins. 6-inch inner pipe.	No	No			-72.90001905	41.84705174
OF-192	6/20/2022	Precast	Endwall	48	Excellent	Good	Concrete discharge continuous flow, foam on surface, no odor, large boulder below plunge pool.	No	Yes	Steady	Clear, foam on surface, no odor, steady flow 3-5 gpa	-72.89013759	41.85975153
OF-191	6/20/2022	Precast	Endwall	36	Excellent	Good	Inflow pipe is concrete.	No	No			-72.89051488	41.85980505
OF-190	6/20/2022						No outfall observed/not located.		No			-72.89010165	41.85979167
OF-23	6/20/2022	Concrete	Endwall	18	Good	Fair	Endwall concrete 18 -inch pipe, parallel to OF-24.	Erosion Control	No			-72.90247146	41.83239501
OF-187	6/21/2022	Concrete	Endwall	18	Good	Good	Concrete block endwall, 18 -inch concrete pipe, discharging into a steam.	No	No			-72.88476566	41.84830979



Outfall ID	Inspection Date	Material	Subtype	Diameter (Inches)	Condition	Erosion Control	Notes	Maintenance Or Erosion Control Needed?	lillicit Discharge?	Illicit Discharge Flow Type	Illicit Discharge Description	Longitude	Latitude
OF-186	6/21/2022	Concrete	Endwall	18	Good	Good	18-inch concrete adjacent to stream culvert.	No	No			-72.88489143	41.84839009
OF-184	6/21/2022	Precast	Endwall	60	Good	Good	60- inch corrugated steel, stream culvert with masonry boulder end wall.	No	No			-72.88470278	41.84845032
OF-185	6/21/2022	stone	Endwall	72	Good	Good	Culvert under a road ending in stone endwall, 72- inch corrugated metal pipe.	No	No			-72.88484651	41.84830979
OF-183	6/21/2022	HDPE	Flared End	16	Good	Good	Flared end HDPE pipe, 16- inch exterior, 14- inch interior. Sticking out from an embankment. There is riprap down embankment.	Νο	No			-72.88587059	41.84980202
OF-180	6/21/2022	Plastic	Endwall	18	Good	Good	In concrete block end wall, 18- inch concrete pipe discharges into stream. Riprap and natural steam rocks are present.	No	No			-72.8868767	41.8522979
OF-179	6/21/2022	Concrete	Endwall	30	Good	Good	30-inch concrete end wall stream culvert. End wall concrete block mortared.	No	No			-72.8871423	41.85225869
Unknown- 1	6/21/2022	HDPE	Flared End	16	Good	Fair	HDPE pipe discharge from catch basin onto dried up shallow ditch. Previously flaredend (cut on angle), no cut straight. Scrap flared end piece still located near pipe.	No	No			-72.88755623	41.85355674
OF-178	6/21/2022	Concrete	Flared End	18	Good	Good	18- inch flared end.	No				-72.88684077	41.85600475
OF-176	6/21/2022	HDPE	Flared End	16	Good	Good	HDPE 16 -inch pipe runs under road, protruding from sloping terrain down from the road. Discharging into a rip rap and partially dried up channel.	Νο	Yes			-72.88737078	41.85704852
OF-175	6/21/2022	HDPE	Flared End	16	Good	Good	16- inch hdpe pipe , culvert for stream.	No	No			-72.88751451	41.85699499
OF-174	6/21/2022	Concrete	Endwall	18	Good	Good	Concrete head wall culvert	No	No			-72.88807146	41.85881486



Outfall ID	Inspection Date	Material	Subtype	Diameter (Inches)	Condition	Erosion Control	Notes	Maintenance Or Erosion Control Needed?	lillicit Discharge?	Illicit Discharge Flow Type	Illicit Discharge Description	Longitude	Latitude
OF-183	6/21/2022	Concrete	Endwall	18	Poor	Good	Stone Endwall with two 18 -inch concrete pipes discharging into a stream. Broken prices of endwall lay in front and below the pipes.	Maintenance	Yes			-72.88791875	41.85876133
OF-189	6/21/2022	Concrete	Endwall	18	Fair	Fair	18 -inch concrete pipe , cast in place end wall, dry, 1/4 full with debris.	Maintenance and Erosion Control	No			-72.88626585	41.86002584
OF-188	6/21/2022	Concrete	Endwall	24	Good	Good	Concrete block and wall with 24 -inch concrete pipe, discharging into pond.	No	No			-72.8859694	41.86007936
OF-196	6/21/2022	Concrete	Flared End	30	Good	Good	30- inch concrete culvert, mortared stone end wall.	No	No			-72.88077714	41.8659533
OF-197	6/21/2022	Concrete	Endwall	30	Good	Good	Headwall to culvert, stream runs under road. 30 -inch concrete pipe entrance to stream water.	Νο	No			-72.88082206	41.86580612
OF-194	6/21/2022	Precast	Endwall	60	Good	Good	Mortared stone end wall, corrugated metal pipe stream culvert.	No	No			-72.87681557	41.86864256
OF-193	6/21/2022	Stone	Endwall	60	Good	Good	Culvert, stone and wall, approximately 60 -inch corrugated metal pipe, discharging into stream.	No	No			-72.87658201	41.86856228
OF-195	6/21/2022	Concrete	Other	Unknown	Fair	Good	Stone lined square ditch with concrete pipe (of uncertain size) mostly covered by debris.	Maintenance	No			-72.87811813	41.86708387
OF-200	6/21/2022	Concrete	Flared End	18	Good	Fair	Concrete flared and pipe at bottom of sloping terrain down from road the road.	Erosion Control	No			-72.88493634	41.8707698
OF-201	6/21/2022	Unknown	Other	Unknown	Poor	Unknown	Discharge end covered, not observed.	Maintenance and Erosion Control	No			-72.88454108	41.86708387
OF-198	6/21/2022	Concrete	Flared End	30	Good	Good	Concrete stream culvert.	No	No			-72.88260072	41.87188021
OF-199	6/21/2022	Concrete	Flared End	30	Good	Good	Concrete, flared end, 30 - inch pipe that runs under road.	No	No			-72.8826097	41.87165278
OF-203	6/21/2022	Concrete	Flared End	24	Good	Good	24 -inch concrete, flared end.	No	No			-72.88852062	41.8688031



Outfall ID	Inspection Date	Material	Subtype	Diameter (Inches)	Condition	Erosion Control	Notes	Maintenance Or Erosion Control Needed?	lillicit Discharge?	Illicit Discharge Flow Type	Illicit Discharge Description	Longitude	Latitude
OF-202	6/21/2022	Concrete	Flared End	24	Poor	Good	Half filled in. Concrete, flared end, 24- inch pipe that runs under road. Rip rap present and discharges into stream that is currently standing water.	Maintenance and Erosion Control	No			-72.88833197	41.86877635
OF-204	6/21/2022	Concrete	Flared End	16	Good	Good	Concrete, flared end. Deadend road discharges to wooded area.	No	No			-72.89065861	41.87085007
OF-205						-	Could not locate.		No			-72.8885835	41.86686311
OF-211	6/21/2022	Clay	Endwall	12	Poor	Poor	12 -inch clay pipe cracked, half full of sediment. Stone stacked headwall.	Maintenance and Erosion Control	No			-72.89261694	41.86374562
OF-210	6/21/2022	Concrete	Other	Unknown	Poor	Poor	95% sediment filled, concrete pipe.	Maintenance and Erosion Control	No			-72.89651563	41.8633576
OF-209	6/21/2022	Concrete	Other	14	Poor	Poor	Concrete. 100% filled with leaves and sediment.	Maintenance and Erosion Control	No			-72.89777327	41.86364527
OF-135	6/21/2022	Clay	Endwall	23	Fair	Fair	23 -inch clay pipe in stone end wall, (6- inch pvc pipe entering catch basin). Discharges into stream that leads to Collinsville dam.	Maintenance and Erosion Control	No			-72.92685173	41.81145482
OF-139	6/21/2022	Stone	Endwall		Good	Good	Stone culvert, stream runs under road, no pipe.	No	No			-72.92638461	41.81232524
OF-138	6/21/2022	Stone	Other	30	Fair	Good	30 by 36 stone box culvert, stream crossing .	Maintenance	No			-72.92654631	41.81239219
OF-134	6/21/2022	Concrete	Endwall	Unknown	Poor	Poor	Concrete end wall, stream culvert pipe filled 80%.	Maintenance and Erosion Control	No			-72.93228654	41.82161783
OF-221	6/21/2022	Concrete	Endwall	Unknown	Poor	Poor	Pipe in headwall, stream flows into pipe to cross under road. 70% filled with debris and leaves.	Maintenance and Erosion Control	No			-72.93229552	41.82161783
OF-219	6/21/2022	Concrete	Endwall	30	Fair	Fair	30 -inch concrete pipe culvert, stream enters here and flows under road. Water that enters is reddish with iron.	Maintenance and Erosion Control	No			-72.93068754	41.82103541
OF-220	6/21/2022	Concrete	Endwall	24	Good	Good	Stream culvert.	No	No			-72.93060669	41.82094168



Outfall ID	Inspection Date	Material	Subtype	Diameter (Inches)	Condition	Erosion Control	Notes	Maintenance Or Erosion Control Needed?	lillicit Discharge?	Illicit Discharge Flow Type	Illicit Discharge Description	Longitude	Latitude
OF-212	6/21/2022	Concrete	Endwall	16	Fair	Good	16- inch concrete pipe at head wall. Surface water enters here and runs under road. Rocks partly block the pipe, and bottom is filled with approximately 20% of sediment.	Maintenance	No			-72.93013058	41.82452316
OF-128	6/21/2022	HDPE	Flared End	10	Excellent	Good	18 -inch pipe discharge to rocky drainage swale.	No	No			-72.92962753	41.82430895
OF-212	6/21/2022	Concrete	Endwall	18	Fair	Fair	Not attached to catch basin. Appears to be diverted via hdpe pipe along road to additional catch basins. 18-inch concrete pipe, mortared stone end wall , pipe end half full.	Maintenance and Erosion Control	No			-72.93013058	41.82452316
OF-130	6/21/2022	HDPE	Flared End	16	Good	Good	HDPE angularly cut pipe discharges off slope onto boulders.	No	No			-72.93055279	41.82562099
OF-124	6/21/2022	Concrete	Flared End	30	Good	Fair	Concrete flared end, 30 - inch pipe	Erosion Control	No			-72.93057076	41.83208042
OF-123	6/21/2022	Concrete	Flared End	18	Good	Good	18- inch concrete pipe receive storm water from road basins and discharges to wet area.	No	No			-72.92971736	41.83054762
OF-122	6/21/2022	Concrete	Other	16	Fair	Fair	16 -inch concrete pipe. Standing water in front of pipe.	Maintenance and Erosion Control	No			-72.93219671	41.83509906
OF-121	6/21/2022	Concrete	Flared End	16	Good	Good	Dry, low area yard drain, discharge to low, wet area at OF-122.	No	No			-72.93255603	41.83524631
OF-127	6/21/2022	Corrugated Steel	Endwall	16	Good	Good	Corrugated metal pipe exiting concrete bridge wall.	No	No			-72.92821717	41.82440267
OF-223	6/21/2022	Concrete	Other	20	Good	Good	20 -inch concrete pipe on steeply sloping terrain down from road, riprap present.	No	No			-72.9324123	41.82538001
OF-131	6/21/2022	Concrete	Other	18	Fair	Poor	End section dislodged due to erosion . Receives storm water from 4 basins.	Maintenance	No			-72.93282553	41.82712044



Outfall ID	Inspection Date	Material	Subtype	Diameter (Inches)	Condition	Erosion Control	Notes	Maintenance Or Erosion Control Needed?	lillicit Discharge?	Illicit Discharge Flow Type	Illicit Discharge Description	Longitude	Latitude
OF-133	6/21/2022	Concrete	Endwall	18	Good	Good	18 -inch concrete outfall. Cement block endwall.	No	No			-72.93366096	41.82173833
OF-214	6/21/2022	HDPE	Other	12	Good	Good	12- Inch HDPE pipe where surface water enters (from residential pvc pipes) to go under the road.	No	No			-72.93381368	41.8167106
OF-215	6/21/2022	Concrete	Other	18	Poor	Poor	Pipe extends 50 -feet behind house -2 sections disconnected.	Maintenance and Erosion Control	No			-72.93340943	41.81661017
OF-142	6/21/2022	Plastic	Endwall	16	Good	Good	Corrugated plastic pipe, set in concrete box drain.	No	No			-72.92797463	41.81413967
OF-143	6/21/2022	Concrete	headwall	20	Good	Good	Concrete drain cast in place headwall, flow received from box drain from across road.	No	No			-72.92791174	41.81402586
OF-140	6/21/2022	Concrete	Endwall	18	Good	Good	Concrete endwall with concrete 18- inch pipe, natural cobble sized rocks leading down slope.	No	No			-72.92858548	41.81303495
OF-137	6/21/2022	Concrete	Endwall	18	Good	Good	18 -inch concrete endwall, discharges to Farmington river.	No	No			-72.92578274	41.8091783



Atlas Technical Consultants, LLC 290 Roberts Street, Suite 301 East Hartford, CT 06108



Client Name: Town of Canton



Outfall ID	
OF-5	

Atlas Technical Consultants, LLC 290 Roberts Street, Suite 301 East Hartford, CT 06108



Client Name: Town of Canton

> Outfall ID OF-6

Site Location: MSA Outfalls Dry Weather I Та



Town of Canton MS4 Outfalls-Dry Weather Inspections	



Atlas Technical Consultants, LLC 290 Roberts Street, Suite 301 East Hartford, CT 06108



Client Name: Town of Canton Site Location: Town of Canton MS4 Outfalls-Dry Weather Inspections **Date:** 2022

Outfall ID	
OF-9	

Atlas Technical Consultants, LLC 290 Roberts Street, Suite 301 East Hartford, CT 06108



Date:

Client Name: Town of Canton



Atlas Technical Consultants, LLC 290 Roberts Street, Suite 301 East Hartford, CT 06108



Date:

Client Name: Town of Canton



Atlas Technical Consultants, LLC 290 Roberts Street, Suite 301 East Hartford, CT 06108



Client Name: Town of Canton Site Location: Town of Canton MS4 Outfalls-Dry Weather Inspections **Date:** 2022

Outfall ID OF-29	

Atlas Technical Consultants, LLC 290 Roberts Street, Suite 301 East Hartford, CT 06108



Client Name: Town of Canton




Outfall ID	
OF-28	

Atlas Technical Consultants, LLC 290 Roberts Street, Suite 301 East Hartford, CT 06108



Date:

Client Name: Town of Canton




Atlas Technical Consultants, LLC 290 Roberts Street, Suite 301 East Hartford, CT 06108



Date:

Client Name: Town of Canton



Atlas Technical Consultants, LLC 290 Roberts Street, Suite 301 East Hartford, CT 06108



Client Name: Town of Canton

> Outfall ID OF-60



N		100			X 17
					X.
See.				Se les	-
Constraint.	2 comp			11/10	2
	Carlo Kar		75.00	(Parties	

Atlas Technical Consultants, LLC 290 Roberts Street, Suite 301 East Hartford, CT 06108



Client Name: Town of Canton Site Location: Town of Canton MS4 Outfalls-Dry Weather Inspections **Date:** 2022

Outfall	
ID	
OF-24	

Atlas Technical Consultants, LLC 290 Roberts Street, Suite 301 East Hartford, CT 06108



Date:

Client Name: Town of Canton



Atlas Technical Consultants, LLC 290 Roberts Street, Suite 301 East Hartford, CT 06108



Client Name: Town of Canton



r	
Outfall ID	
ID	
OF-50	

Atlas Technical Consultants, LLC 290 Roberts Street, Suite 301 East Hartford, CT 06108



Date:

Client Name: Town of Canton



Atlas Technical Consultants, LLC 290 Roberts Street, Suite 301 East Hartford, CT 06108



Client Name: Town of Canton



Outfall	
Outfall ID OF-19	
06-19	
	Kara and a second
	have the second

Atlas Technical Consultants, LLC 290 Roberts Street, Suite 301 East Hartford, CT 06108



Date:

Client Name: Town of Canton



Atlas Technical Consultants, LLC 290 Roberts Street, Suite 301 East Hartford, CT 06108



Client Name: Town of Canton Site Location: Town of Canton MS4 Outfalls-Dry Weather Inspections **Date:** 2022

Outfall ID OF-20	

Atlas Technical Consultants, LLC 290 Roberts Street, Suite 301 East Hartford, CT 06108



Client Name: Town of Canton




Outfall ID OF-20	

Atlas Technical Consultants, LLC 290 Roberts Street, Suite 301 East Hartford, CT 06108



Date:

Client Name: Town of Canton



Atlas Technical Consultants, LLC 290 Roberts Street, Suite 301 East Hartford, CT 06108



Date:

Client Name: Town of Canton



Atlas Technical Consultants, LLC 290 Roberts Street, Suite 301 East Hartford, CT 06108



Client Name: Town of Canton



Outfall ID	
OF-160	

Atlas Technical Consultants, LLC 290 Roberts Street, Suite 301 East Hartford, CT 06108



Client Name: Town of Canton



Outfall ID	
ID OF-159	
01-157	
	the second second second second
	aller of the second
	Cardina and Card
	A PERFECTION
	En la de la desta de la des
	and the second sec
	and the second states in the
	1 Star and a start of the
L	

Atlas Technical Consultants, LLC 290 Roberts Street, Suite 301 East Hartford, CT 06108



Client Name: Town of Canton



Outfall	
Outfall ID	
OF-166	

Atlas Technical Consultants, LLC 290 Roberts Street, Suite 301 East Hartford, CT 06108



Client Name: Town of Canton




r	
Outfall	
Outfall ID	
OF-165	

Atlas Technical Consultants, LLC 290 Roberts Street, Suite 301 East Hartford, CT 06108



Date:

Client Name: Town of Canton



Atlas Technical Consultants, LLC 290 Roberts Street, Suite 301 East Hartford, CT 06108



Client Name: Town of Canton




Outfall ID OF-164	

Atlas Technical Consultants, LLC 290 Roberts Street, Suite 301 East Hartford, CT 06108



Client Name: Town of Canton





Atlas Technical Consultants, LLC 290 Roberts Street, Suite 301 East Hartford, CT 06108



Date:

2022

Client Name: Town of Canton Site Lo Town o

ocation:	
of Canton MS4 Outfalls-Dry Weather Inspections	
of Canton MS4 Outjatts-Dry weather Inspections	


Outfall ID OF-167	

Atlas Technical Consultants, LLC 290 Roberts Street, Suite 301 East Hartford, CT 06108



Date:

Client Name: Town of Canton



Atlas Technical Consultants, LLC 290 Roberts Street, Suite 301 East Hartford, CT 06108



Client Name: Town of Canton Site Location: Town of Canton MS4 Outfalls-Dry Weather Inspections **Date:** 2022

-	
Outfall	
ID	
OF-170	

Atlas Technical Consultants, LLC 290 Roberts Street, Suite 301 East Hartford, CT 06108



Client Name: Town of Canton

Outfall ID OF-56





Atlas Technical Consultants, LLC 290 Roberts Street, Suite 301 East Hartford, CT 06108



Client Name: Town of Canton



Outfall	
Outfall ID	
OF-33	

Atlas Technical Consultants, LLC 290 Roberts Street, Suite 301 East Hartford, CT 06108



Client Name: Town of Canton Site Location: Town of Canton MS4 Outfalls-Dry Weather Inspections **Date:** 2022

Outfall	
ID	
OF-38	

Atlas Technical Consultants, LLC 290 Roberts Street, Suite 301 East Hartford, CT 06108



Client Name: Town of Canton



-	
Outfall	
Outfall ID	
OF-172	

Atlas Technical Consultants, LLC 290 Roberts Street, Suite 301 East Hartford, CT 06108



Date:

Client Name: Town of Canton




Atlas Technical Consultants, LLC 290 Roberts Street, Suite 301 East Hartford, CT 06108



Date:

Client Name: Town of Canton



Atlas Technical Consultants, LLC 290 Roberts Street, Suite 301 East Hartford, CT 06108



Date:

Client Name: Town of Canton



Atlas Technical Consultants, LLC 290 Roberts Street, Suite 301 East Hartford, CT 06108



Client Name: Town of Canton



Outfall	
ID	<u></u>
OF-23	

Atlas Technical Consultants, LLC 290 Roberts Street, Suite 301 East Hartford, CT 06108



Client Name: Town of Canton



Outfall ID OF-187	

Atlas Technical Consultants, LLC 290 Roberts Street, Suite 301 East Hartford, CT 06108



Client Name: Town of Canton

Outfall






Atlas Technical Consultants, LLC 290 Roberts Street, Suite 301 East Hartford, CT 06108



Date:

Client Name: Town of Canton



Atlas Technical Consultants, LLC 290 Roberts Street, Suite 301 East Hartford, CT 06108



Client Name: Town of Canton



Outfall ID OF-185	

Atlas Technical Consultants, LLC 290 Roberts Street, Suite 301 East Hartford, CT 06108



Client Name: Town of Canton



Outfall ID OF-183	

Atlas Technical Consultants, LLC 290 Roberts Street, Suite 301 East Hartford, CT 06108



Client Name: Town of Canton




Outfall ID OF-180	

Atlas Technical Consultants, LLC 290 Roberts Street, Suite 301 East Hartford, CT 06108



Client Name: Town of Canton Site Location: Town of Canton MS4 Outfalls-Dry Weather Inspections



Outfall ID OF-179	
OF-179	a the second
	San March Contraction
	The second second
	The second second
	and a second of
	A NACONS

Atlas Technical Consultants, LLC 290 Roberts Street, Suite 301 East Hartford, CT 06108



Client Name: Town of Canton



Outfall	
Outfall ID OF-178	
OF-178	A CONTRACT OF
	A ST I AMERICAN AND A ST AND A
	S WEITER L
	A CONTRACTOR OF A CONTRACTOR O
	とすい、「「「「「「「」」、「」、
L	

Atlas Technical Consultants, LLC 290 Roberts Street, Suite 301 East Hartford, CT 06108



Client Name: Town of Canton

Date:
2022

Outfall	
Outfall ID OF-176	

Atlas Technical Consultants, LLC 290 Roberts Street, Suite 301 East Hartford, CT 06108



Client Name: Town of Canton



Outfall	
Outfall ID OF-175	
	a second a second and a second
	and the second sec
	STE TO A CONTRACT OF A STATE
	and the second
	State 17 / State State
	A Martin Carlos
	the second se
	And the second second

Atlas Technical Consultants, LLC 290 Roberts Street, Suite 301 East Hartford, CT 06108



Client Name: Town of Canton



Outfall	
Outfall ID OF-174	

Atlas Technical Consultants, LLC 290 Roberts Street, Suite 301 East Hartford, CT 06108



Client Name: Town of Canton



Outfall	
ID	
OF-183	

Atlas Technical Consultants, LLC 290 Roberts Street, Suite 301 East Hartford, CT 06108



Client Name: Town of Canton



Outfall	
ID	
Outfall ID OF-189	

Atlas Technical Consultants, LLC 290 Roberts Street, Suite 301 East Hartford, CT 06108



Client Name: Town of Canton Site Location: Town of Canton MS4 Outfalls-Dry Weather Inspections **Date:** 2022

Outfall ID OF-188	

Atlas Technical Consultants, LLC 290 Roberts Street, Suite 301 East Hartford, CT 06108



Client Name: Town of Canton



Outfall ID	
OF-196	

Atlas Technical Consultants, LLC 290 Roberts Street, Suite 301 East Hartford, CT 06108



Client Name: Town of Canton



Outfall ID OF-197	

Atlas Technical Consultants, LLC 290 Roberts Street, Suite 301 East Hartford, CT 06108



Client Name: Town of Canton



Outfall ID	
OF-194	

Atlas Technical Consultants, LLC 290 Roberts Street, Suite 301 East Hartford, CT 06108



Client Name: Town of Canton

Date:
2022

Outfall ID OF-193	

Atlas Technical Consultants, LLC 290 Roberts Street, Suite 301 East Hartford, CT 06108



Client Name: Town of Canton



Outfall	
Outfall ID	
OF-195	

Atlas Technical Consultants, LLC 290 Roberts Street, Suite 301 East Hartford, CT 06108



Client Name: Town of Canton Site Location: Town of Canton MS4 Outfalls-Dry Weather Inspections **Date:** 2022

Outfall ID OF-200	

Atlas Technical Consultants, LLC 290 Roberts Street, Suite 301 East Hartford, CT 06108



Date:

2022

Client Name: Town of Canton

Outfall ID	
ID	
OF-201	
	1
	A STATE OF A
	and the second sec
<u> </u>	<u>n</u>

Atlas Technical Consultants, LLC 290 Roberts Street, Suite 301 East Hartford, CT 06108



Client Name: Town of Canton



Outfall ID	
ID OF-198	

Atlas Technical Consultants, LLC 290 Roberts Street, Suite 301 East Hartford, CT 06108



Client Name: Town of Canton



Outfall ID OF-199	

Atlas Technical Consultants, LLC 290 Roberts Street, Suite 301 East Hartford, CT 06108



Client Name: Town of Canton



Outfall	
Outfall ID	
OF-203	
01 205	
1	
	and the second sec
	A REAL PROPERTY AND A REAL
	and the second
L	

Atlas Technical Consultants, LLC 290 Roberts Street, Suite 301 East Hartford, CT 06108



Client Name: Town of Canton




Outfall	
ID OF-202	

Atlas Technical Consultants, LLC 290 Roberts Street, Suite 301 East Hartford, CT 06108



Client Name: Town of Canton





Atlas Technical Consultants, LLC 290 Roberts Street, Suite 301 East Hartford, CT 06108



Client Name: Town of Canton



Outfall	
Outfall ID	
OF-211	
	The state of the state of the
	a second s
	2
	The state of the s
	and the second sec
	I was a family to the second sec
	All and the second second

Atlas Technical Consultants, LLC 290 Roberts Street, Suite 301 East Hartford, CT 06108



Client Name: Town of Canton Site Location: Town of Canton MS4 Outfalls-Dry Weather Inspections **Date:** 2022


Outfall	
ID	
OF-210	

Atlas Technical Consultants, LLC 290 Roberts Street, Suite 301 East Hartford, CT 06108



Date:

Client Name: Town of Canton Site Location: Town of Canton MS4 Outfalls-Dry Weather Inspections



Atlas Technical Consultants, LLC 290 Roberts Street, Suite 301 East Hartford, CT 06108



Date:

Client Name: Town of Canton

Site Location: Town of Canton MS4 Outfalls-Dry Weather Inspections



Atlas Technical Consultants, LLC 290 Roberts Street, Suite 301 East Hartford, CT 06108



Client Name: Town of Canton Site Location: Town of Canton MS4 Outfalls-Dry Weather Inspections



Outfall	
ID	
OF-139	


Atlas Technical Consultants, LLC 290 Roberts Street, Suite 301 East Hartford, CT 06108



Date:

2022

Site Location:	
Town of Canton MS4 Outfalls-Dry	
Weather Inspections	



Atlas Technical Consultants, LLC 290 Roberts Street, Suite 301 East Hartford, CT 06108



Date:

2022

Client Name: *Town of Canton* **Site Location:** *Town of Canton MS4 Outfalls-Dry Weather Inspections*

Outfall	
Outfall ID	
OF-134	

Atlas Technical Consultants, LLC 290 Roberts Street, Suite 301 East Hartford, CT 06108



Date: 2022

Client Name: <i>Town of Canton</i>	Site Location: Town of Canton MS4 Outfalls-Dry	
10mm of Camon	Weather Inspections	

Outfall ID	
ID	
OF-221	

Atlas Technical Consultants, LLC 290 Roberts Street, Suite 301 East Hartford, CT 06108



Client Town

nt Name: n of Canton	Site Location: <i>Town of Canton MS4 Outfalls-Dry</i> <i>Weather Inspections</i>	Date: 2022
	Weather Inspections	

Outfall	
Outfall ID OF-219	

Atlas Technical Consultants, LLC 290 Roberts Street, Suite 301 East Hartford, CT 06108



Date:

2022

Client Name: *Town of Canton* Site Location: Town of Canton MS4 Outfalls-Dry Weather Inspections

Outfall ID	
OF-220	

Atlas Technical Consultants, LLC 290 Roberts Street, Suite 301 East Hartford, CT 06108



Client Name: Town of CantonSite Location: Town of Canton MS4 Outfalls-Dry Weather InspectionsDate: 2022

Outfall	
ID	
Outfall ID OF-212	

Atlas Technical Consultants, LLC 290 Roberts Street, Suite 301 East Hartford, CT 06108



Date:

2022

Client Name: *Town of Canton*

Outfall ID OF-128





Atlas Technical Consultants, LLC 290 Roberts Street, Suite 301 East Hartford, CT 06108



Date:

2022

Client Name: *Town of Canton*

Outfall ID OF-212





Atlas Technical Consultants, LLC 290 Roberts Street, Suite 301 East Hartford, CT 06108



Date:

2022

Site Location:	
Town of Canton MS4 Outfalls-Dry	
Weather Inspections	

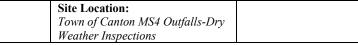
Outfall ID	
OF-130	


Atlas Technical Consultants, LLC 290 Roberts Street, Suite 301 East Hartford, CT 06108



Date:

2022





Atlas Technical Consultants, LLC 290 Roberts Street, Suite 301 East Hartford, CT 06108



Date:

2022

Client Name: *Town of Canton* Site Location: Town of Canton MS4 Outfalls-Dry Weather Inspections



Atlas Technical Consultants, LLC 290 Roberts Street, Suite 301 East Hartford, CT 06108



Client Name: Town of CantonSite Location: Town of Canton MS4 Outfalls-Dry Weather Inspections	Date: 2022
--	------------

Outfall ID	
OF-122	
	Sold Lands Call State
	and the second

Atlas Technical Consultants, LLC 290 Roberts Street, Suite 301 East Hartford, CT 06108



Date:

2022

Client Name: *Town of Canton* Site Location: Town of Canton MS4 Outfalls-Dry Weather Inspections



Atlas Technical Consultants, LLC 290 Roberts Street, Suite 301 East Hartford, CT 06108



Date: 2022

Outfall	
Outfall ID OF-127	

Atlas Technical Consultants, LLC 290 Roberts Street, Suite 301 East Hartford, CT 06108



Date:

2022



Outfall ID OF-223	

Atlas Technical Consultants, LLC 290 Roberts Street, Suite 301 East Hartford, CT 06108



Date:

2022






Atlas Technical Consultants, LLC 290 Roberts Street, Suite 301 East Hartford, CT 06108



Date:

2022





Atlas Technical Consultants, LLC 290 Roberts Street, Suite 301 East Hartford, CT 06108



Date: 2022

Client Name: *Town of Canton*

ame: Canton	Site Location: Town of Canton MS4 Outfalls-Dry Weather Inspections	
----------------	--	--

Outfall	
ID	
OF-214	

Atlas Technical Consultants, LLC 290 Roberts Street, Suite 301 East Hartford, CT 06108



Client Name: *Town of Canton*

Outfall ID OF-215





Date: 2022

Atlas Technical Consultants, LLC 290 Roberts Street, Suite 301 East Hartford, CT 06108



Date:

2022

Client Name: *Town of Canton*

Outfall ID OF-142

	Site Location:
	Town of Canton MS4 Outfalls-Dry
i	Weather Inspections
	Weather Inspections





Atlas Technical Consultants, LLC 290 Roberts Street, Suite 301 East Hartford, CT 06108



Date:

2022

Client Name: Town of Canton Site Location: Town of Canton MS4 Outfalls-Dry Weather Inspections

Outfall	
ID	
OF-143	

Atlas Technical Consultants, LLC 290 Roberts Street, Suite 301 East Hartford, CT 06108



Date:

2022




Outfall ID	
OF-140	

Atlas Technical Consultants, LLC 290 Roberts Street, Suite 301 East Hartford, CT 06108









Town of Canton MS4 Dry Weather Sampling

Analytical Results

	Inspection Date	Condition	n Discharge Description	Screening Indicators						
Outfall ID				Chlorine Residual	Ammonia as Nitrogen	MBAS	Conductivitiy	Salinity	Escherichia Coli	Total Coliforms
				mg/L			umhos/cm	ppt	MPN/10	
OF-26	6/20/22	Good	Clear flow, iron staining	<0.02	<0.05	<0.05	378	<0.5	<10	529
OF-192	6/20/22	Excellent	Clear, foam on surface, no odor, steady flow 3-5 gpa	<0.02	<0.05	<0.05	240	<0.5	309	5,790

Notes:	
* All highlighted bacterial concentrations are required for follow-up investigations.	
*Highlighting is based on the following criteria;	
 E. Coli >235/100mL for Swimming Areas, and >410 col/100mL for all others. 	
2. Total Coliform > 500 col/100mL	
3. Fecal Coliform >31 col/100 mL for Class SA and >260 col/100mL for Class SB	
4. Enterococci >104 col/100mL for Swimming Areas and >500 col/100mL for all others.	
5. Ammonia >0.5 mg/L	
5. Surfactants (MBAS) > 0.25 mg/L	
7. Chlorine: detectable level	
8. Conductivity >1,500 uS	
9. Salinity ≥ 0.5 ppt	





Thursday, July 14, 2022

Attn: Kay Lehoux ATC Associates 290 Roberts St., Suite 301 East Hartford, CT 06108

Project ID: CANTON SDG ID: GCL59985 Sample ID#s: CL59985 - CL59986

This laboratory is in compliance with the NELAC requirements of procedures used except where indicated.

This report contains results for the parameters tested, under the sampling conditions described on the Chain Of Custody, as received by the laboratory. This report is incomplete unless all pages indicated in the pagination at the bottom of the page are included.

A scanned version of the COC form accompanies the analytical report and is an exact duplicate of the original.

If you are the client above and have any questions concerning this testing, please do not hesitate to contact Phoenix Client Services at ext.200. The contents of this report cannot be discussed with anyone other than the client listed above without their written consent.

Sincerely yours,

St.lle

Phyllis/Shiller Laboratory Director

NELAC - #NY11301 CT Lab Registration #PH-0618 MA Lab Registration #M-CT007 ME Lab Registration #CT-007 NH Lab Registration #213693-A,B NJ Lab Registration #CT-003 NY Lab Registration #11301 PA Lab Registration #68-03530 RI Lab Registration #63 UT Lab Registration #CT00007 VT Lab Registration #VT11301



Environmental Laboratories, Inc. 587 East Middle Turnpike, P.O.Box 370, Manchester, CT 06045 Tel. (860) 645-1102 Fax (860) 645-0823



SDG Comments

July 14, 2022

SDG I.D.: GCL59985

Reported Total Coliform



Environmental Laboratories, Inc. 587 East Middle Turnpike, P.O.Box 370, Manchester, CT 06045 Tel. (860) 645-1102 Fax (860) 645-0823

Sample Id Cross Reference

July 14, 2022

SDG I.D.: GCL59985

Project ID: CANTON

Client Id	Lab Id	Matrix
OF-26	CL59985	SURFACE WATER
OF-192	CL59986	SURFACE WATER



Environmental Laboratories, Inc. 587 East Middle Turnpike, P.O.Box 370, Manchester, CT 06045 Tel. (860) 645-1102 Fax (860) 645-0823

Analysis Report

July 14, 2022

CANTON

OF-26

FOR: Attn: Kay Lehoux **ATC Associates** 290 Roberts St., Suite 301 East Hartford, CT 06108

Sample Information

Sample Information		Custody Inforn	<u>nation</u>	<u>Date</u>	<u>Time</u>
Matrix:	SURFACE WATER	Collected by:		06/20/22	10:20
Location Code:	ATC-EHDAS	Received by:	SW	06/20/22	16:45
Rush Request:	Standard	Analyzed by:	see "By" below		
P.O.#:			Data		

Laboratory Data

SDG ID: GCL59985 Phoenix ID: CL59985

Parameter	Result	RL/ PQL	Units	Dilution	Date/Time	Ву	Reference
Escherichia Coli	<10	10	MPN/100 mls	10	06/20/22 18:00	GS/LJ	SM9223B-16
Total Coliforms	529	10	MPN/100 mls	10	06/20/22 18:00	GS/DT	SW9223B-16
Chlorine Residual	< 0.02	0.02	mg/L	1	06/20/22 18:35	AKS	SM4500CI-G-00
Conductivity	378	5.00	umhos/cm	1	06/20/22	MW/EG	SM2510B-11
MBAS	< 0.05	0.05	mg/L	1	06/20/22 20:46	AKS	SM5540 C-11
Ammonia as Nitrogen	< 0.05	0.05	mg/L	1	06/23/22	KDB	E350.1
Salinity	< 0.5	0.5	ppt	1	06/20/22	PK	SM2520B-10

RL/PQL=Reporting/Practical Quantitation Level ND=Not Detected BRL=Below Reporting Level

Comments:

Project ID:

Client ID:

The regulatory hold time for Chlorine is immediately. This Chlorine was performed in the laboratory and may be considered outside of hold-time.

The LAS standard used for the MBAS analysis has a molecular weight of 342 g/mol.

If you are the client above and have any questions concerning this testing, please do not hesitate to contact Phoenix Client Services at ext.200. The contents of this report cannot be discussed with anyone other than the client listed above without their written consent.

Phyllis Shiller, Laboratory Director July 14, 2022 Reviewed and Released by: Sarah Bell, Project Manager



Environmental Laboratories, Inc. 587 East Middle Turnpike, P.O.Box 370, Manchester, CT 06045 Tel. (860) 645-1102 Fax (860) 645-0823

Analysis Report

July 14, 2022

CANTON

OF-192

FOR: Attn: Kay Lehoux ATC Associates 290 Roberts St., Suite 301 East Hartford, CT 06108

Sample Information

		<u>edeted</u>	lation	<u> </u>	-
Matrix:	SURFACE WATER	Collected by:		06/20/22	
Location Code:	ATC-EHDAS	Received by:	SW	06/20/22	
Rush Request:	Standard	Analyzed by:	see "By" below		
P.O.#:			Data		CC

Laboratory Data

Custody Information

SDG ID: GCL59985 Phoenix ID: CL59986

<u>Time</u> 15:40 16:45

Date

Parameter	Result	RL/ PQL	Units	Dilution	Date/Time	Ву	Reference
Escherichia Coli	309	10	MPN/100 mls	10	06/20/22 18:00	GS/LJ	SM9223B-16
Total Coliforms	5790	10	MPN/100 mls	10	06/20/22 18:00	GS/DT	SW9223B-16
Chlorine Residual	< 0.02	0.02	mg/L	1	06/20/22 18:36	AKS	SM4500CI-G-00
Conductivity	240	5.00	umhos/cm	1	06/20/22	MW/EG	SM2510B-11
MBAS	< 0.05	0.05	mg/L	1	06/20/22 20:47	AKS	SM5540 C-11
Ammonia as Nitrogen	< 0.05	0.05	mg/L	1	06/23/22	KDB	E350.1
Salinity	< 0.5	0.5	ppt	1	06/20/22	PK	SM2520B-10

RL/PQL=Reporting/Practical Quantitation Level ND=Not Detected BRL=Below Reporting Level

Comments:

Project ID:

Client ID:

The regulatory hold time for Chlorine is immediately. This Chlorine was performed in the laboratory and may be considered outside of hold-time.

The LAS standard used for the MBAS analysis has a molecular weight of 342 g/mol.

If you are the client above and have any questions concerning this testing, please do not hesitate to contact Phoenix Client Services at ext.200. The contents of this report cannot be discussed with anyone other than the client listed above without their written consent.

Phyllis Shiller, Laboratory Director July 14, 2022 Reviewed and Released by: Sarah Bell, Project Manager



Environmental Laboratories, Inc. 587 East Middle Turnpike, P.O.Box 370, Manchester, CT 06045 Tel. (860) 645-1102 Fax (860) 645-0823

QA/QC Report

July 14, 2022

QA/QC Data

SDG I.D.: GCL59985

Parameter	Blank	B l k RL	Sample Result	Dup Result	Dup RPD	LCS %	LCSD %	LCS RPD	MS %	MSD %	MS RPD	% Rec Limits	% RPD Limits
QA/QC Batch 629806 (umhos/c	m), QC	Sample	No: CL5	9845 (C	L59985	, CL59	986)						
Conductivity Comment:	BRL	5.00	163	163	0	95.6						85 - 115	20
Additional criteria matrix spike acc	eptance	range is	75-125%.										
QA/QC Batch 629766 (mg/L), Q	C Samp	ole No:	CL59985	(CL5998	35, CL5	9986)							
MBAS Comment:	BRL	0.05	<0.05	<0.05	NC	90.4			88.2			85 - 115	20
Additional criteria matrix spike acc	eptance	range is	75-125%.										
QA/QC Batch 629990 (mg/L), Q	C Samp	ole No:	CL59073	(CL5998	35, CL5	9986)							
Ammonia as Nitrogen	BRL	0.05	<0.10	<0.10	NC	99.0			98.0			90 - 110	20
QA/QC Batch 629747 (mg/L), Q	C Samp	ole No:	CL59608	(CL5998	35, CL5	9986)							
Chlorine Residual	BRL	0.02	<0.02	<0.02	NC	97.9							

If there are any questions regarding this data, please call Phoenix Client Services at extension 200.

RPD - Relative Percent Difference

LCS - Laboratory Control Sample

LCSD - Laboratory Control Sample Duplicate

MS - Matrix Spike

MS Dup - Matrix Spike Duplicate

NC - No Criteria

Intf - Interference

Phyllis Shiller, Laboratory Director July 14, 2022

nces Report

	Analysis	Units	
	RL	Criteria	
		Criteria	
		RL	
		Result	
GCL29985 - AI C-EHDAS			
		Criteria	
		Phoenix Analyte	
		code	

Phoenix Laboratories does not assume responsibility for the data contained in this exceedance report. It is provided as an additional tool to identify requested criteria exceedences. All efforts are made to ensure the accuracy of the data (obtained from appropriate agencies). A lack of exceedence information does not necessarily suggest conformance to the criteria. It is ultimately the site professional's responsibility to determine appropriate compliance.

*** No Data to Display ***

Page 7 of 11



REASONABLE CONFIDENCE PROTOCOL LABORATORY ANALYSIS QA/QC CERTIFICATION FORM

Laboratory Name: Phoenix Environmental Labs, Inc.

Project Location: CANTON

Client: ATC Associates
Project Number:
Sampling Date(s): 6/20/2022

Laboratory Sample ID(s): CL59985, CL59986

List RCP Methods Used (e.g., 8260, 8270, et cetera) None

1	For each analytical method referenced in this laboratory report package, were all specified QA/QC performance criteria followed, including the requirement to explain any criteria falling outside of acceptable guidelines, as specified in the CT DEP method-specific Reasonable Confidence Protocol documents?	✔ Yes □ No
1A	Were the method specified preservation and holding time requirements met?	✓ Yes □ No
1B	VPH and EPH methods only:Was the VPH or EPH method conducted withoutsignificant modifications (see section 11.3 of respective RCP methods)	□ Yes □ No ☑ NA
2	Were all samples received by the laboratory in a condition consistent with that described on the associated Chain-of-Custody document(s)?	✓ Yes □ No
3	Were samples received at an appropriate temperature (< 6 Degrees C)?	□ Yes ☑ No □ NA
4	Were all QA/QC performance criteria specified in the CTDEP Reasonable Confidence Protocol documents achieved?	✓ Yes □ No
5	a) Were reporting limits specified or referenced on the chain-of-custody?	✓ Yes □ No
	b) Were these reporting limits met?	🗹 Yes 🗌 No
6	For each analytical method referenced in this laboratory report package, were results reported for all constituents identified in the method-specific analyte lists presented in the Reasonable Confidence Protocol documents?	🗌 Yes 🗹 No
7	Are project-specific matrix spikes and laboratory duplicates included in the data set?	🗌 Yes 🗹 No

Notes: For all questions to which the response was "No" (with the exception of question #7), additional information must be provided in an attached narrative. If the answer to question #1, #1A or 1B is "No", the data package does not meet the requirements for "Reasonable Confidence". This form may not be altered and all questions must be answered.

I, the undersigned, attest under the pains and penalties of perjury that, to the best of my knowledge and belief and based upon my personal inquiry of those responsible for providing the information contained in this analytical report, such information is accurate and complete.										
Authorized Signature: <u><i>Whan See</i></u> Position: Project Manager										
Printed Name: Ethan Lee	Date: Thursday, July 14, 2022									
Name of Laboratory Phoenix Environmental Labs	, Inc.									

This certification form is to be used for RCP methods only.

CTDEP RCP Laboratory Analysis QA/QC Certification Form - November 2007 Laboratory Quality Assurance and Quality Control Guidance Reasonable Confidence Protocols





Environmental Laboratories, Inc. 587 East Middle Turnpike, P.O.Box 370, Manchester, CT 06045 Tel. (860) 645-1102 Fax (860) 645-0823

RCP Certification Report

July 14, 2022

SDG I.D.: GCL59985

SDG Comments

Temperature above 6C:

The samples were received in a cooler with ice packs. The samples were delivered to the Laboratory within a short period of time after sample collection. Therefore no significant bias is suspected.

No RCP analyses are included with this report. The RCP narrative is provided at the request of the client.

Wet Chemistry Analysis

Were all QA/QC performance criteria specified in the Reasonable Confidence Protocol documents achieved? Yes.

Instrument:

BECKMAN DU720 06/20/22-1 Shawn Akomeah, Chemist 06/20/22

CL59985, CL59986

The initial calibration met all criteria including a standard run at the reporting level. All method verification standards and blanks met criteria.

QC (Batch Specific):

Batch 629806 (CL59845)

CL59985, CL59986

All LCS recoveries were within 85 - 115 with the following exceptions: None. Additional criteria matrix spike acceptance range is 75-125%.

QC (Site Specific):

Batch 629766 (CL59985)

CL59985, CL59986

All LCS recoveries were within 85 - 115 with the following exceptions: None. All MS recoveries were within 75 - 125 with the following exceptions: None. Additional criteria matrix spike acceptance range is 75-125%.

NITROGEN

Were all QA/QC performance criteria specified in the Reasonable Confidence Protocol documents achieved? Yes.

Instrument:

LACHAT 06/23/22-1

Kandi Della Bella, Chemist 06/23/22

CL59985, CL59986

The initial calibration met all criteria including a standard run at the reporting level. All method verification standards and blanks met criteria.

QC (Batch Specific):

Batch 629990 (CL59073)

CL59985, CL59986 All LCS recoveries were within 85 - 115 with the following exceptions: None.





Environmental Laboratories, Inc. 587 East Middle Turnpike, P.O.Box 370, Manchester, CT 06045 Tel. (860) 645-1102 Fax (860) 645-0823

RCP Certification Report

July 14, 2022

SDG I.D.: GCL59985

NITROGEN

Additional criteria: LCS acceptance range for waters is 85-115% and for soils is 75-125%. MS acceptance range is 75-125%.

Temperature Narration

The samples were received at 9.1C with cooling initiated. (Note acceptance criteria for relevant matrices is above freezing up to 6°C)

Temp 1°C Pg of	Fax: Phone: X Email: kay lehoux@oneatlas.com	Project P.O: This section MUST be completed with Bottle Quantities.		107 14 04 34 05 16 04	3 3		MA MCP Certification	ction GW-1 PDF ction GW-2 GIS/Key ction GW-2 GIS/Key by GW-3 Other by S-1 Data Package by S-2 Tier II Checklist i DEC S-3 Full Data Package* MWRA eSMART Phoenix Std Report	CT *3
RECORD	0, Manchester, CT 06040 Fax (860) 645-0823 645-8726	Canton Kay Lehoux Attas CTDAS						(Residential) CW Protection CW Protection Cother CA Mobility CA Mobility Residential DEC	State where samples were collected:
CHAIN OF CUSTODY RECORD	587 East Middle Turnpike, P.O. Box 370, Manchester, CT 06040 Email: info@phoenixlabs.com Fax (860) 645-0823 Client Services (860) 645-8726	Project: Report to: Invoice to: QUOTE #		411 C31 C31 C31 C31 C31	× × × ×		Date:	und: ay* says* ayse	
Ċ	587 East Mi Email: Inc.		Identification Date:	Sample Date Time Matrix Sampled Sampled	SW 6/2012 1020 SW 6/20122 1540				
	PHOENX &	Atlas 290 Roberts Street East Hartford, CT 06108	Client Sample - Information - Identification Sampler's Date: Date:	Customer Sample Identification	0F-26		Accepted by:	CTDAS Rates	
	PHC Environme	Customer: Address: 3	Sampler's Signature Matrix Code: Water Awwater B=Bulk L=Liquid	PHOENIX USE ONLY SAMPLE #	59985 59986		Relinquis to by	Comments, Special CTDAS Rates	

Farmington River Watershed Association (FRWA) Town of Canton: 2022 Bacteria Sampling

	Sampling			Proximity to	Landmark/Facility	Bacterial				
ID	Date	Latitude	Longitude	Location	Name	Escheriachia Coli MPN/10	Total Coliforms 00mL			
	6/6/2022					53.6	913.9			
	6/20/2022					44.3	1732.9			
	7/11/2022					53.8	2419.6			
CB-28	7/25/2022	41.83616	-72.929891	ds	Rt 44	83.9	>2419.6			
	8/8/2022					816.4	>2419.6			
	8/22/2022					49.5	>2419.6			
	9/7/2022					1553.1	>2419.6			
	6/6/2022					93.8	960.6			
	6/21/2022					101.9	387.3			
CB-1200	7/11/2022	41 04525	-72.92519	at	94 shorn, brook rd	95.9 63.8	1986.3			
CD-1200	7/25/2022 8/8/2022	41.84525	-72.92519	at	84 cherry brook rd	816.4	>2419.6 >2419.6			
	8/22/2022					88.2	>2419.6			
	9/7/2022					1732.9	>2419.6			
	6/6/2022					113.7	1011.2			
	6/20/2022					86.2	>2419.6			
	7/11/2022					178.2	2419.6			
CB-2330	7/25/2022	41.8531	-72.92006	ds	Humphrey Rd	115.3	>2419.6			
	8/8/2022				. ,	2419.6	>2419.6			
	8/22/2022					35.9	>2419.6			
	9/7/2022					1732.9	>2419.6			
	6/6/2022					196.8	1011.2			
	6/20/2022					121.1	>2419.6			
	7/11/2022	41.85869		us		79.4	>2419.6			
CB-3220	7/25/2022		-72.91335		Barbourtown Rd	166.4	>2419.6			
	8/8/2022					1413.6	>2419.6			
	8/22/2022					108.6	>2419.6			
	9/7/2022					1413.6	>2419.6			
	6/6/2022		-72.91323	ds	Culvert on Barbourtown Rd at Jehovah's Witnesses of Canton	85.7	1011.2			
DA 70	6/20/2022	44.0005.4				60.2	1986.3			
BA-73	7/11/2022 7/25/2022	41.86054				344.8	>2419.6			
					Barbourtown Rd	365.4	>2419.6			
	8/8/2022				Barbourtown Ru	816.4	>2419.6			
	8/24/2022					2419.0	>2419.6			
	9/7/2022					1046.2	>2419.6			
	6/6/2022					5.2	829.7			
	6/20/2022	41.87683	-72.9239			5.2	1413.6			
	7/11/2022					13.4	>2419.6			
BA-2350	7/25/2022			ds	Barbourtown Rd	71.2	>2419.6			
	8/8/2022					1203.3	>2419.6			
	8/24/2022					2419.0	>2419.6			
	9/7/2022			l		1986.3	>2419.6			
	6/6/2022					17.3	755.6			
	6/20/2022 7/11/2022					17.5 816.4	1413.6 >2419.6			
CB-5290	7/25/2022	41.87327	-72.906293	at	West Rd	17.1	>2419.6			
CD-3230	8/8/2022	T1.0/ J2/	12.300233	aı	ννεσι κα	517.2	>2419.6			
	8/22/2022					260.3	>2419.6			
	9/7/2022					770.1	>2419.6			
	6/6/2022					416.0	960.6			
	6/20/2022					214.3	>2419.6			
	7/11/2022					816.4	>2419.6			
CB-4140	7/25/2022	41.86497	-72.90848	ds	Meadow Rd	1986.3	>2419.6			
	8/8/2022	1	-			2419.6	>2419.6			
	8/22/2022					2419.6	>2419.6			
	9/7/2022					1299.7	>2419.6			
	6/6/2022					172.6	960.6			
	6/20/2022					151.5	1732.9			
	7/11/2022					155.3	>2419.6			
CB-8560	7/25/2022	41.89439	-72.89397	at	NCVFA Firehouse	62.4	>2419.6			
	8/8/2022				[1732.9	>2419.6			
	8/22/2022					54.5	>2419.6			
	9/7/2022					816.4	>2419.6			



Farmington River Watershed Association (FRWA) Town of Canton: 2022 Bacteria Sampling

	6/6/2022					7.5	870.4
	6/20/2022					13.4	1299.7
	7/11/2022					10.9	1203.3
SB-370	7/25/2022	41.89815	-72.892739	us	culvert at Church	17.3	>2419.6
	8/8/2022					79.8	1986.3
	8/22/2022					13.2	>2419.6
	9/7/2022					1203.3	>2419.6
	6/6/2022	41.90968	-72.8992	ds		4.1	755.6
	6/20/2022					22.3	>2419.6
CB-10540	7/11/2022				Cherry Brook Rd RT 179	77.1	2419.6
CD-10540	7/25/2022				CHEITY BLOOK KU KT 179	95.9	>2419.6
	8/8/2022			135.4		135.4	>2419.6
	8/22/2022					98.8	>2419.6
	9/7/2022					816.4	>2419.6
	6/6/2022					1.0	829.7
	6/20/2022					15.8	2419.6
UN-1050	7/11/2022	41.87618	-72.89831		Charpy Brook Rd RT 170	7.5	2419.6
001-1020	7/25/2022	41.8/018	-72.89831	us	Cherry Brook Rd RT 179	16.0	>2419.6
	8/8/2022					1553.1	>2419.6
	8/22/2022					98.8	>2419.6
	9/7/2022					1413.6	>2419.6

Notes:

* All highlighted bacterial concentrations are required for follow-up investigations at associated outfall.

*Highlighting is based on the following criteria;

1. E. Coli >235/100mL for Swimming Areas, and >410 col/100mL for all others.

2. Total Coliform > 500 col/100mL

3. Fecal Coliform >31 col/100 mL for Class SA and >260 col/100mL for Class SB

4. Enterococci >104 col/100mL for Swimming Areas and >500 col/100mL for all others.

*ds - downstream, us - upstream, at - At



Farmington River Watershed Association (FRWA) Town of Canton: 2022 Nutrient Sampling

				Nutrients											
ID	Sampling Date	Latitude	Longitude	Ammonia as N	Nitrogen Oxides (NO _x)	Total Nitrogen	Total Dissolved Nitrogen	Total Phosphorus	Total Dissolved Phosphorus	Total Kdjedhal Nitrogen (TKN)					
				mg/L											
CB-28	。 6/21/2022	41.836164	-72.929891	0.007	0.385	0.446	0.413	0.018	0.022	0.061					
CD 20	8/22/2022	41.050104	-72.929091	0.004	0.501	0.562	0.540	0.016	0.011	0.061					
CB-1200	6/21/2022	41.84525	-72.92519	0.017	0.358	0.425	0.419	0.017	0.018	0.067					
	8/22/2022	41.84525	-72.92319	0.006	0.454	0.519	0.495	0.016	0.006	0.065					
CB-2330	6/21/2022	41.8531	-72.92006	0.029	0.354	0.444	0.42	0.02	0.014	0.09					
CB-2330	8/22/2022	41.0551	-72.92000	0.025	0.560	0.707	0.659	0.015	0.012	0.147					
CD 2220	6/21/2022	41.85869	-72.91335	0.045	0.338	0.418	0.4	0.02	0.013	0.08					
CB-3220	8/22/2022	41.85869	-72.91335	0.011	0.950	1.030	1.030	0.016	0.010	0.080					
CD 4140	6/21/2022	41.86497	72 000 40	0.012	0.308	0.39	0.362	0.012	0.011	0.082					
CB-4140	8/22/2022	41.80497	-72.90848	0.268	0.066	1.080	0.872	0.064	0.023	1.014					
CB-5290	6/21/2022	41 070070	-72.906293	0.005	0.235	0.301	0.302	0.013	0.011	0.066					
CB-5290	8/22/2022	41.873272	-72.906293	0.007	0.201	0.259	0.262	0.013	0.013	0.058					
	6/21/2022	44 00 420	72 00207	0.019	0.219	0.317	0.31	0.017	0.013	0.098					
CB-8560	8/22/2022	41.89439	-72.89397	0.172	0.014	0.287	0.271	0.029	0.018	0.273					
CD 105 40	6/21/2022	44,00060	72 0002	0.006	0.354	0.463	0.385	0.019	0.012	0.109					
CB-10540	8/22/2022	41.90968	-72.8992	0.012	1.845	1.910	1.830	0.014	0.012	0.065					
BA-73	6/21/2022	41.86054	-72.91323	0.011	0.135	0.215	0.206	0.014	0.018	0.08					
BA-2350	6/21/2022	41.87683	-72.9239	0.011	0.055	0.153	0.16	0.02	0.02	0.098					
CD 270	6/21/2022	44 000446	72 002720	0.009	0.144	0.288	0.257	0.022	0.016	0.144					
SB-370	8/22/2022	41.898146	-72.892739	0.003	0.483	0.600	0.550	0.035	0.015	0.117					
	6/21/2022	44.07640	72 00024	0.009	0.433	0.486	0.497	0.012	0.014	0.053					
UN-1050	8/22/2022	41.87618	-72.89831	0.010	0.458	0.498	0.482	0.015	0.012	0.040					

Notes:

* All highlighted bacterial concentrations are required for follow-up investigations at associated outfall.

*Highlighting is based on the following criteria;

- 1. Ammonia: >0.5 mg/L
- 2. Surfactants (MBAS): > 0.25 mg/L
- 3. Chlorine: detectable level
- 4. Conductivity: >1,500 uS
- 5. Salinity: ≥ 0.5 ppt
- 6.Total phosphorus > 0.3 mg/l
- 7. Total nitrogen > 2.5 mg/l



Farmington River Watershed Association (FRWA) Town of Canton: 2022 Chlorine Sampling

	Sampling Date			Proximity to Location		General Parameters										
ID		Latitude	Longitude		Location Description	Chloride (ppm)	NaCL (%)	Conductivity (uS/cm)	Specific Conductivity (uS/cm)	Salinity (psu)	Total Dissolved Solids (mg/L)	Turbidty (NTU)	Chlorine (mV)			
BA-73	11/1/2022	41.86063	-72.91324	us	culvert on Barbourtown Rd	25	0.004	97.3	124.8	0.06	81	0.4	141.5			
	1/13/2022	41.85866	-72.91343	ds	Barbourtown Rd bridge by CBP School	32	0.005									
	1/19/2022	41.85866	-72.91343	ds	Barbourtown Rd bridge by CBP School	less	less									
	3/21/2022	41.85866	-72.91343	ds	Barbourtown Rd bridge by CBP School	less	less	77.2	114.9	0.05	12,955.0	97.7				
CB-3220	5/27/2022	41.85866	-72.91343	ds	Barbourtown Rd bridge by CBP School	less	0.005	97.9	117	0.05	10,211.4	94.3	37			
CB-3220	6/22/2022	41.85866	-72.91343	ds	Barbourtown Rd bridge by CBP School	less	less	101.5	123.7	0.06	9,852.2	87.9	22			
	7/19/2022	41.85866	-72.91343	ds	Barbourtown Rd bridge by CBP School	29	0.005	142.1	142.5	0.07	7,039.8	95.9	50			
	8/16/2022	41.85866	-72.91343	ds	Barbourtown Rd bridge by CBP School	43	0.007	216.2	236.2	0.11	4,625.8	114.2	69			
	11/1/2022	41.85866	-72.91343	ds	Barbourtown Rd bridge by CBP School	29	0.005	65.1	85.1	0.04	55.0	1.04	138.1			
	1/13/2022	41.82165	-72.88339	at	Shops at Farmington Valley	65	0.011									
	1/19/2022	41.82165	-72.88339	at	Shops at Farmington Valley	65	0.011									
	3/21/2022	41.82165	-72.88339	at	Shops at Farmington Valley	65	0.011	219.1	315.8	0.15	4,565.0	98.6				
	5/27/2022	41.82165	-72.88339	at	Shops at Farmington Valley	87	0.014	328.5	392.3	0.19	3,044.2	93.8	131			
JB-4120	6/22/2022	41.82165	-72.88339	at	Shops at Farmington Valley	108	0.018	385.1	472.5	0.23	2,596.9	64	144			
	7/19/2022	41.82165	-72.88339	at	Shops at Farmington Valley	108	0.018	425	434.4	0.21	2,352.7	89.7	113			
	8/16/2022	41.82165	-72.88339	at	Shops at Farmington Valley	251	0.041	852.4	957.6	0.47	1,173.2	69.1	243			
	11/1/2022	41.82165	-72.88339	at	Shops at Farmington Valley	290	0.048	891	1110	0.55	721.0	16.89	83.4			
	11/14/2022	41.82165	-72.88339	at	Shops at Farmington Valley	77	0.013	257.5	372.1	0.18	242.0	17.63	157.8			

Notes:

*All highlighted bacterial concentrations are required for follow-up investigation at assoicated outfall.

*Highlighting is based on the following criteria;

1. Ammonia: >0.5 mg/L

2. Surfactants (MBAS): >0.25 mg/L

3. Chlorine: detectable level

4. Conductivity: >1,500 uS

- 5. Salinity: ≥ 0.5 ppt
- 6. Turbidity: >5 NTU

*ds - downstream, us - upstream, at - At



ATTACHMENT V

Town of Canton 2022 Catchment Assessment and Priority Ranking Matrix

Catchment ID	Number of Outfalls Included	: Receiving Water(s)	Previous Screening Results Indicate Likely Sewer Input? ¹	Discharging to Area of Concern to Public Health? 2	Frequency of Past Discharge Complaints	Receiving Water Quality ³	Density of Generating Sites ⁴	Age of Development/ Infrastructure ⁵	Historic Combined Sewers or Septic? ⁶	Aging Septic? 7	Culverted Streams? ⁸	Additional Characteristics	Sewer Repair/Failure Nearby?	Urbanized Area	DCIA >11% ⁹	Impaired Waterbody		Priority Ranking Low Priority: 0-5
Info			Catchment inspections and sample results	GIS Maps	Municipal Staff	Impaired Waters List	Land Use/GIS Maps, Aerial Photography	Land Use Information, Visual Observation	Municipal Staff, GIS Maps	Land Use, Municipal Staff	GIS and Storm System Maps	Other	Municipal Staff, GIS Maps			CLEAR	Score	Low Priority: 0-5 Problem: 6-9 High Priority: ≥10
S	Scoring Criteria		Yes = 3 (Problem Catchment) No = 0	Yes = 3 No = 0	Frequent = 3 Occasional = 2	Poor = 3 Fair = 2	High = 3 Medium = 2	High = 3 Medium = 2	Yes = 3 No = 0	Yes = 3 No = 0	Yes = 3 No = 0	Description	Yes=2 No=0	Yes =1 No = 0	Yes =1 No = 0	Yes =1 No = 0		
4309-00-1	None	Cherry Brook	o	0	None = 0 0	Good = 0 0	Low = 1 1	Low = 1 3	0		0	Cleared Agricultural farmland with some residential housing	0	0	0	0	4	Low Priority
4319-11-1 4309-01-1	None	Unnamed stream Cherry Brook, unnamed streams	0	3	0	0	0	1	0		0	Wooded Cleared agricultural land, some wooded areas with	0	0	0	0	4	Low Priority Problem
4309-02-1	None	Cherry Brook, Titan's Pond Cherry	3	3	0	0	1	1	0		3	light residential Wooded with light residential housing	0	0	0	0	11	High Priority
4309-00-2-R1	None	Brook, unnamed streams	3	0	0	0	1	1	0		3	Wooded with residential housing	0	0	0	0	8	Problem
4309-00-2-R2	None	Cherry Brook, unnamed streams	3	0	0	0	2	1	0		3	Mainly residential housing with wooded areas.	0	0	0	0	9	Problem
4308-19-2-R1 4308-18-1	None	Unnamed stream Spruce Brook, unnamed streams	0	0	0	0	1	1	0		0	Wooded area with light residential housing Wooded with light residential housing	0	0	0	0	2	Low Priority
4309-03-1	None	Unnamed streams	3	0	0	0	2	1	0		3	Residential housing Residential housing with light cleared agricultural farmland and lightly	0	0	0	0	9	Problem
4318-00-1	None	Towards Hop Brook River in Simsbury	0	0	0	0	3	1	0		0	wooded areas Mainly residential housing with wooded areas.	0	0	0	0	4	Low Priority
4308-18-2-R1	None	Spruce Brook, unnamed streams	0	0	0	0	0	1	0		0	Wooded area with Ski mountain	0	0	0	0	1	Low Priority
4309-05-1	17	Barbour Brook	0	0	0	0	2	1	0		3	Residential housing with light cleared agricultural farmland and lightly wooded areas	0	0	0	0	6	Problem
4318-04-1-L1	15	Unnamed streams	0	0	0	0	3	2	0		3	Mainly residential housing with lightly wooded areas	0	1	0	0	9	Problem
4309-04-1	6	Unnamed streams	3	0	0	0	3	2	0		3	Mainly residential housing with lightly wooded areas	2	0	0	0	13	High Priority
4300-14-1	16	Unnamed streams	0	0	0	0	2	1	0		3	A mixture of cleared agriculutural farmland and residential housing, as well as lightly wooded areas	0	1	o	0	7	Problem
4309-00-2-R4	2	Cherry Brook, unnamed streams	3	0	0	3	1	1	0		3	Mainly cleared agricultural farmland with light residential housing and wooded areas	0	0	0	3	14	High Priority
4318-04-1	None	Towards Od Reservoir in Simsbury	0	0	0	0	0	0	0		0	Wooded	0	1	0	0	1	Low Priority
4308-00-2-R1 4309-00-2-R3	None	Towards Hallman Pond Cherry Brook,	0	0	0	0	0	0	0		0	Wooded Cleared agricultural	0	0	0	0	0	Exempt Low Priority
4300-00-4+R6	None	unnamed streams Towards Chase Pond		0	0	0	1	1	0		0	farmland Wooded with light residential housing	0	0	0	0	2	Low Priority
4317-00-1	None	Towards Jim Brook Cherry Brook,	0	3	0	0	1	1	0		0	Wooded with light residential housing Mainly residential housing	0	1	0	0	6	Problem
4300-15-1 4312-01-1	20	Humphrey Pond	0	3	0	0	3	3	0		3	with lightly wooded areas A mixture of residential housing and lightly wooded	0	0	0	0	12	High Priority High Priority
4300-00-4+R7	None	Chase Pond	0	0	0	0	0	0	0		0	areas	0	0	0	0	0	Exempt
4309-00-2-R5	9	Cherry Brook	3	0	0	3	2	1	0		3	Mainly residential with wooded areas	0	1	0	3	16	High Priority
4300-16-1	29	Cherry Brook, Bahre Pond	0	0	0	0	2	2	0		3	Mainly residential with wooded and cleared agricultural farmland areas Mainly residental housing	2	1	0	0	10	High Priority
4300-00-4+R8	5	Chase Pond	0	0	0	0	2	2	0		0	with wooded areas and lightly cleared agricultural farmland	0	1	0	0	5	Low Priority
4312-00-1	4	Werner Woods Dam, Burke Pond	0	3	0	0	2	2	0		3	Mainly residential housing with wooded areas.	0	1	0	0	11	Problem
4300-00-4+R9	None	Farmington River	3	0	0	0	3	2	0		0	Cleared agriculutral farmland and/or industrial/commercial sites	0	1	1	0	10	Problem
4300-00-4+R10	13	Nepaug River, Holkfelder Pond	0	0	0	0	3	2	0		3	Cleared agricultural farmland and/or industrial/commercial sites	0	1	1	0	10	High Priority
4300-18-1-L1	3	Unnamed Stream, Upper Mills Pond	0	3	0	0	3	3	0		3	Residential housing with lightly wooded areas, as well industrial/commercial sites	0	1	1	0	14	High Priority
4310-00-3-L2	None	Nepaug Reservoir	0	3	0	0	3	2	0		0	Residential with wooded areas, as well as a reservoir	0	1	0	0	9	Problem
4310-00-3-R5	7	Nepaug River, Holkfelder Pond	0	0	0	0	2	1	0		3	Residential housing with wooded areas	0	1	0	1	8	Problem
4312-00-2-L2	14	Cooper Pond, Roaring Brook	3	3	0	0	3	3	0		3	A mixture of residential housing and industrial/commercial sites, as well as wooded areas	0	1	1	0	17	High Priority
4300-17-1	3	Unnamed streams	0	3	0	0	2	1	0		3	Mainly residential housing with wooded areas.	0	1	1	0	11	High Priority
4300-00-4+R11	23	Rattlesnake Hill Brook, Farmington	0	3	0	0	3	3	0		3	A mixture of resiential housing and	0	1	1	0	14	High Priority
4300-18-1	2	River Unnamed Streams,	0	3	0	0	1	1	0		3	industrial/commercial sites Mainly open parks with light	0	1	1	0	10	High Priority
4312-00-2-L1	None	Lower Mills Pond Bond Pond	0	3	0	0	1	1	0		0	residential housing Residential housing with lightly wooded areas	2	1	1	0	9	Problem
4317-01-1	None	Unnamed Pond	0	0	0	0	3	3	0		0	Industrial/commercial site(s) with wooded areas	0	1	0	0	7	Problem
4300-16-2-R1	None	Unnamed Stream, Rattlesnake Hill Brook	0	3	0	0	2	2	0		3	Residential housing with wooded areas	0	1	1	0	12	High Priority
4300-00-4+R12 4312-02-1	9	Spring Brook Towards Secret lake and Cherry Park	0	0	0	0	3	3	0		3	Highly populated area with residential housing Residential housing	0	1	1	0	11	High Priority Problem
Olfactory or visual Ammonia 2.0.5 mg Ammonia 2.0.5 mg Ammonia 2.0.5 mg Catchments that disch. Poor = Waters with Fair = Water quality Ocor = Waters with Good = No water q Generating sites are in Age of development ar Medium = Development Areas once served by c Aging septic systems at Any river or stream th	Pondin Avon Scoring Criteria: Trevious screening results indicate likely sever input if any of the following are true: Offactory or visual evidence of sewage, Ammonia 2.0.5 mg/L, surfactants 2.0.25 mg/L, and bacteria levels greater than the water quality criteria applicable to the receiving water, or Ammonia 2.0.5 mg/L, surfactants 2.0.25 mg/L, and detectable levels of chlorine Catchments that discharge to or in the vicinity of any of the following areas: public beaches, recreational areas, drinking water supplies, or shellfish beds Catchments that discharge to or in the vicinity of any of the following areas: public beaches, recreational areas, drinking water supplies, or shellfish beds teceving water quality based on latest version of State of Connecticut Integrated Water Quality Report. Poor Patters with approved TMDLs (Category 4 Waters) where illicit discharges have the potential to contain the pollutant identified as the cause of the impairment Fair = Water quality impairments Good = No water quality impairments Good = No water quality impairments Good = No water quality impairments ge of development and infrastructure: Itel industrial areas greater than 40 years old Itel industrial areas greater than 40 years old Low = Developments less than 20 years old Low = served by combined severs and but have been searated, or areas once served by septic systems but have been converted to sanitary severs. Signing split's yeters Signing split's yeterisms 30 years or olde in resedential areas. S														<u>, </u>			

